

Test Valley Borough Council Brownfield Register

The Government has made it a legal requirement for Councils to prepare and publish a Brownfield Register. This register will provide up-to-date, publically available information of brownfield land that is suitable for housing. This will improve the quality and consistency of data held by the local planning authority which will provide certainty for developers and communities, encouraging investment in local areas.

Through Annex 2 of the National Planning Policy Framework, the Government defines brownfield sites (or previously developed land) as land which has already been built on and either currently contains buildings/structures, or has done so in the recent past.

Brownfield sites do not include:

- Land occupied by agricultural or forestry buildings
- Certain minerals and waste disposal sites where restoration plans are in place
- Land in built-up areas such as private residential gardens, parks, recreation grounds and allotments
- Land where the previous development have blended into the landscape.

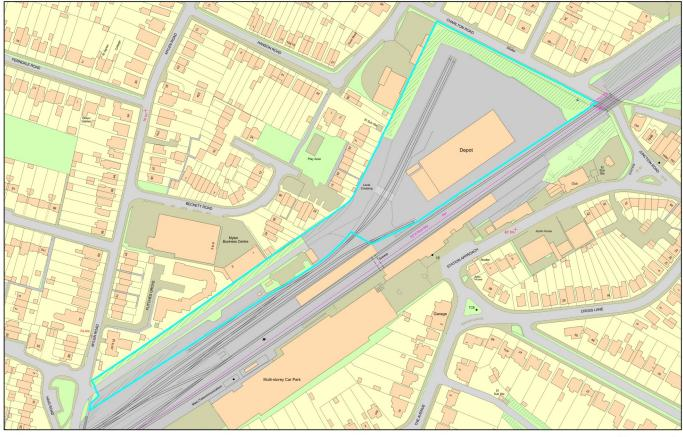
To be included, sites must also be:

- Available for residential development
- Suitable for residential development, in accordance with policies in the adopted Local Plan and the NPPF and free from adverse impacts on the natural environment, habitats or built heritage that cannot be mitigated
- Viable and capable of being delivered within 5 years or developed later on (likely to take place within 15 years)
- At least 0.25 hectares in size or capable of supporting five or more dwellings

This is Part 1 of the Brownfield Register which is a catalogue of all of the brownfield sites which meet the criteria and are considered suitable for housing development irrespective of whether they currently have planning permission.

A site's inclusion onto Part 1 of the Brownfield Register does not give it any formal status, or grant permission in principle or in any sense infer that planning permission will be granted for residential development. Similarly it does not affect the status of sites that already have planning permission or are allocated in the Local Plan for development.

This Register will be reviewed annually allowing further sites to be added and others to be removed; ensuring the most up-to-date information is available. This year the Council has entered sites on Part 1 of the register only. No sites have been included on Part 2. A decision will be taken in due course whether to enter any sites on Part 2 of the register in future years, which would grant 'permission in principle' for residential development, subject to the required publicity and consultation being undertaken, prior to their inclusion.





Site Reference: SHELAA28 Site Name: Andover Station freight yard, Andover, Hampshire



This map is reproduced from Ordnance Survey Material with the Permission of Ordnance Survey on behalf of the controller of her majesty's stationery office © Crown Copyright. Unauthorised reproduction infringes Crown Copyright and may lead to prosecution or civil proceedings. Test Valley Borough Council 100024295 2020.



Site Reference: SHELAA131

Site Name: Abbots Manor Farmyard, Leckford, Hampshire



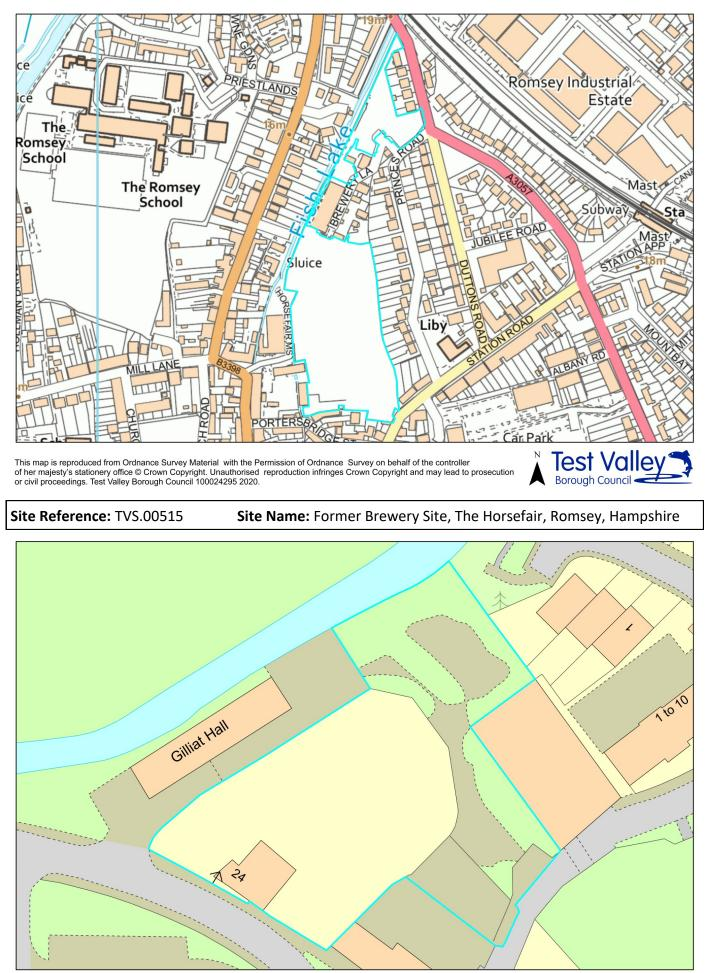
Borough Council

<text>

This map is reproduced from Ordnance Survey Material with the Permission of Ordnance Survey on behalf of the controller of her majesty's stationery office © Crown Copyright. Unauthorised reproduction infringes Crown Copyright and may lead to prosecution or civil proceedings. Test Valley Borough Council 100024295 2020.

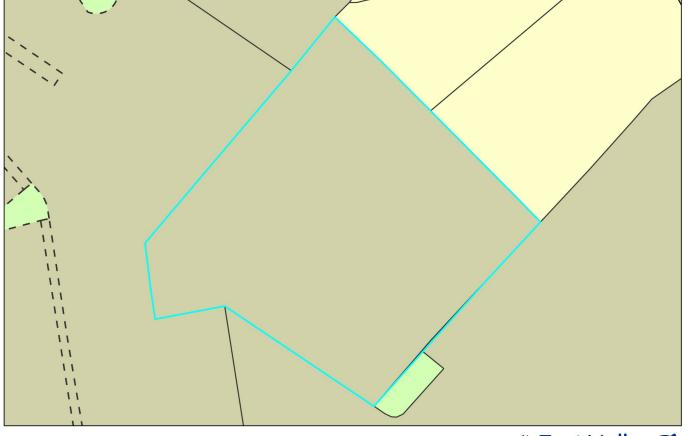


14 Site Name: George Yard and Black Swan Yard, Eastern Avenue, Andover, Hampshire





Site Name: Anton Laundry, Marlborough Street, Andover, Hampshire





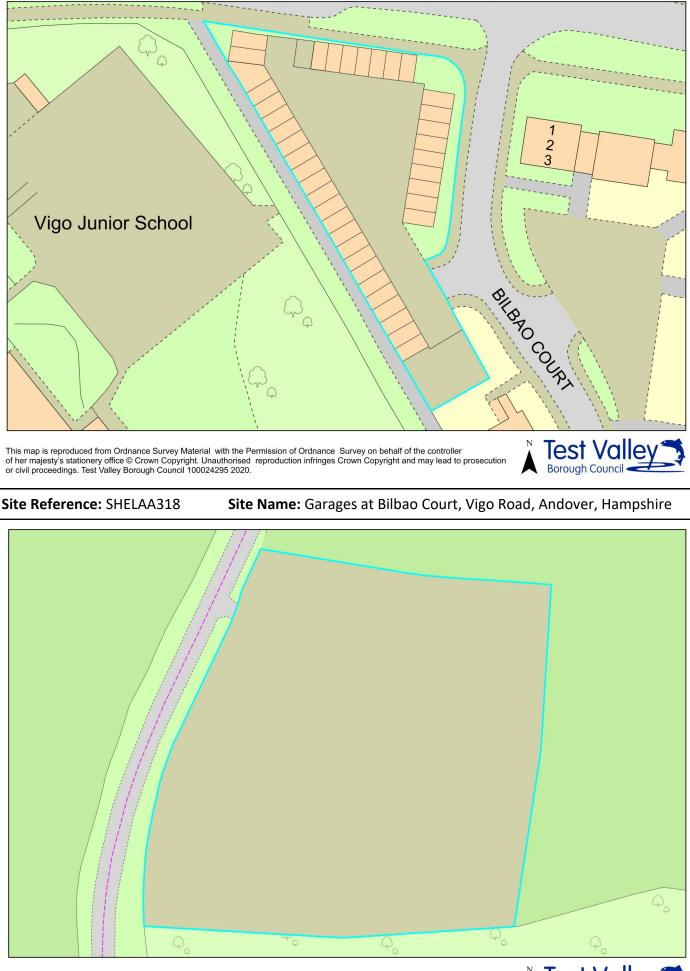
Site Reference: SHELAA156

Site Name: Land at Eastwood Court, Romsey, Hampshire



This map is reproduced from Ordnance Survey Material with the Permission of Ordnance Survey on behalf of the controller of her majesty's stationery office © Crown Copyright. Unauthorised reproduction infringes Crown Copyright and may lead to prosecution or civil proceedings. Test Valley Borough Council 100024295 2020.

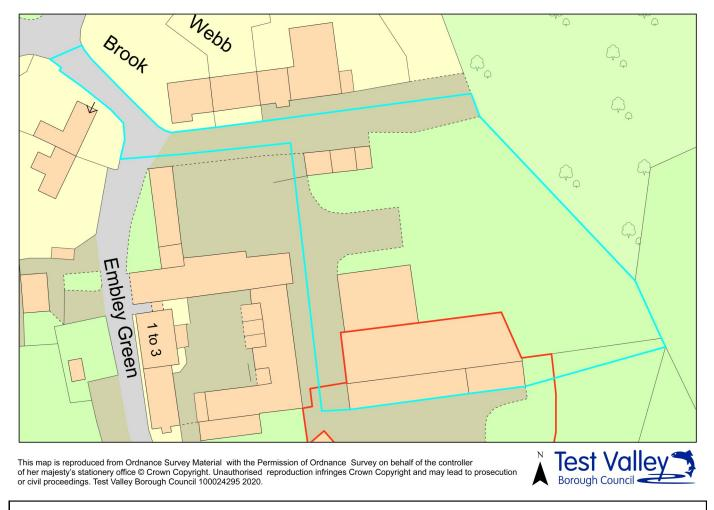




Borough Council

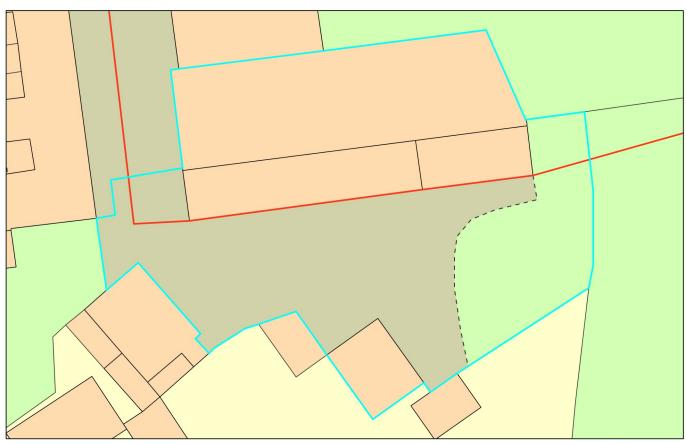
Site Reference: 18/01680/OUTS

Site Name: Pure 8 Tyre Tech Limited, Ashfield Sawmill, Southampton Road,



Site Reference: 18/02158/FULLS

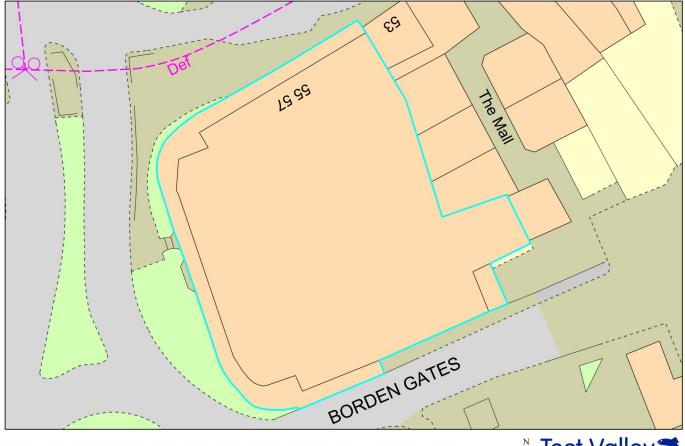
Site Name: Land Adjacent Home Farm, Embley Lane, East Wellow, Romsey



This map is reproduced from Ordnance Survey Material with the Permission of Ordnance Survey on behalf of the controller of her majesty's stationery office © Crown Copyright. Unauthorised reproduction infringes Crown Copyright and may lead to prosecution or civil proceedings. Test Valley Borough Council 100024295 2020.



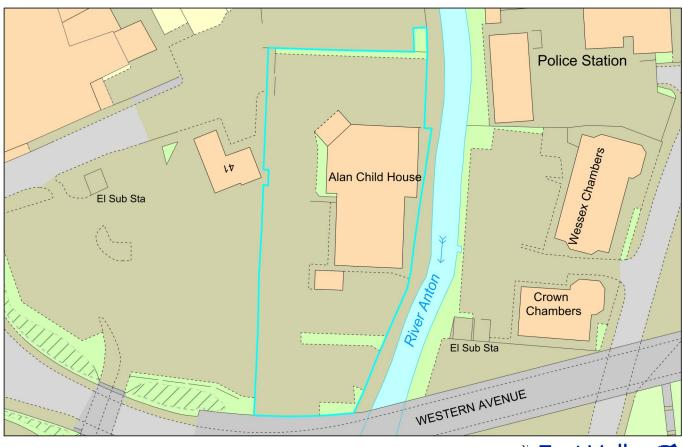
Site Name: Home Farm, Embley Lane, East Wellow, Hampshire



Borough Council

Site Reference: Andover Masterplan

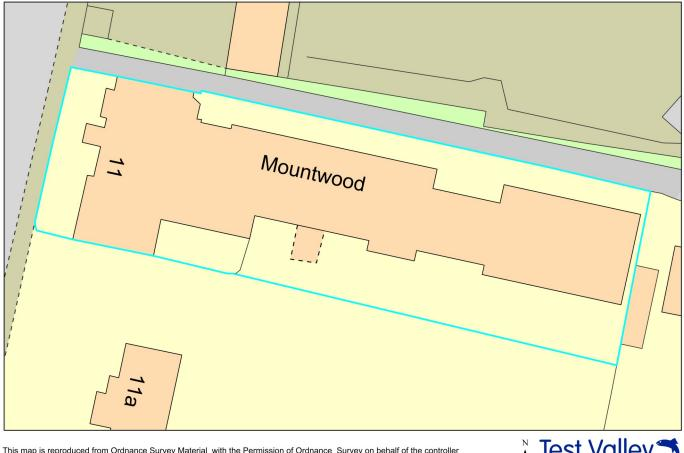
Site Name: Former Sainsbury's, Bridge Street, Andover, Hampshire



This map is reproduced from Ordnance Survey Material with the Permission of Ordnance Survey on behalf of the controller of her majesty's stationery office © Crown Copyright. Unauthorised reproduction infringes Crown Copyright and may lead to prosecution or civil proceedings. Test Valley Borough Council 100024295 2022. Test Valley

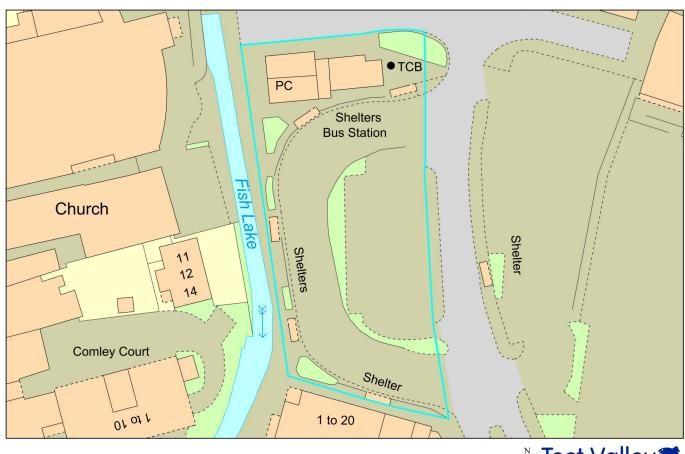
Site Reference: Andover Masterplan

Site Name: Alan Child House, Andover, Hampshire





Site Reference: SHELAA349 Site Name: Mountwood Nursling Home, Andover, Hampshire

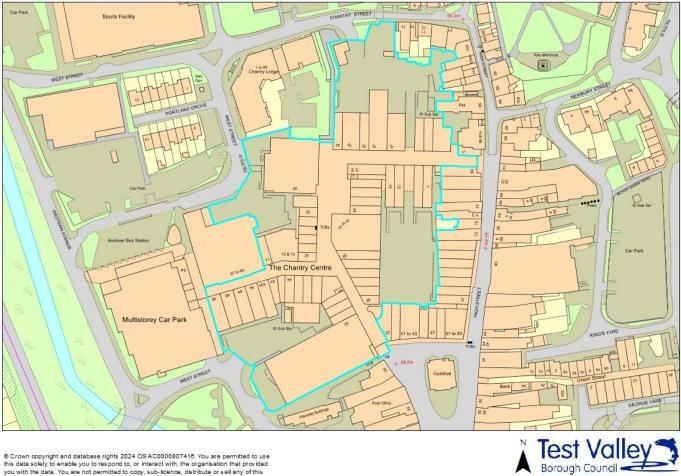


This map is reproduced from Ordnance Survey Material with the Permission of Ordnance Survey on behalf of the controller of her majesty's stationery office © Crown Copyright. Unauthorised reproduction infringes Crown Copyright and may lead to prosecution or civil proceedings. Test Valley Borough Council 100024295 2022.



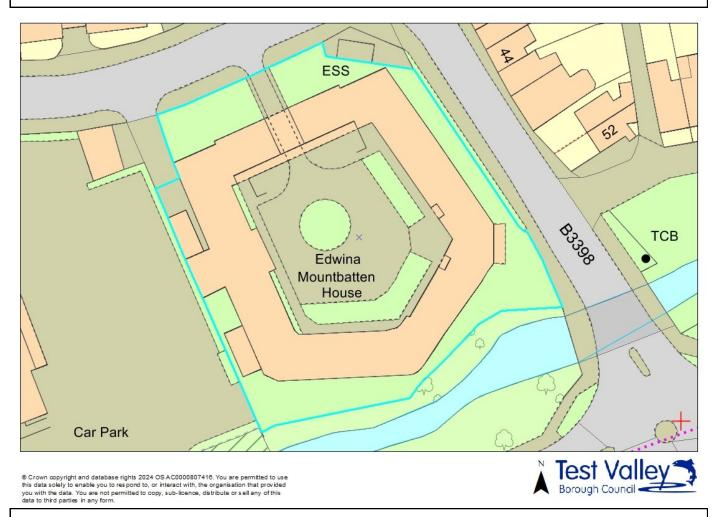
Site Reference: Romsey Masterplan

Site Name: Romsey Bus Station, Romsey, Hampshire



© Crown copyright and database rights 2024 OS AC0000807416. You are permitted to use this data solely to enable you to respond to, or interact with, the organisation that provided you with the data. You are not permitted to copy, sub-licence, distribute or sell any of this data to third parties in any form.

Site Reference: Andover Masterplan Site Name: Chantry Centre, Andover, Hampshire



Site Reference: Romsey Masterplan

Site Name: Edwina Mountbatten House, Romsey, Hampshire

Test Valley Borough CouncilBeech HurstWeyhill RoadAndoverHampshireSP10 3AJ01264 368000