NOTICE OF MAKING OF ARTICLE 4 DIRECTION

TOWN AND COUNTRY PLANNING (GENERAL PERMITTED DEVELOPMENT) ORDER 2015

Land at Upper Clatford Andover Hampshire

TEST VALLEY BOROUGH COUNCIL ("the Council") hereby give notice that:-

- 1. They have made a direction pursuant to Article 4(1) of the Town and Country Planning (General Permitted Development) Order 2015 ("the Order")
- 2. The Direction relates to land at Upper Clatford Andover in Hampshire, which is more particularly shown on the several plans accompanying the direction, and its effect is that the permission granted by Article 3 of the Order does not apply to the following Classes of development, namely
 - i) development within Class A of Part 5 to Schedule 2 of the Order (use of land as a caravan site),
 - ii) development within Class C of Part 5 to Schedule 2 of the Order (use of land by members of certain recreational organisations),
- 3. The Direction was confirmed by the Council on 23rd march 2022.
- 4. A copy of the Direction and of the accompanying plans may be viewed at all reasonable hours at the Council's offices at Beech Hurst, Weyhill Road, Andover, Hampshire.
- 5. The Direction was made pursuant to Article 4(1) of the Order, and having been confirmed by the Council in accordance with sub-paragraphs (9) and (10) of paragraph 1 of Schedule 3 to the Order, will come into force on 29th March 2022.

Dated this 25th day of March 2022

Karen Dunn

Head of Legal and Democratic Services

Test Valley Borough Council

TOWN AND COUNTRY PLANNING (GENERAL PERMITTED DEVELOPMENT) ORDER 2015, AS AMENDED

DIRECTION MADE UNDER ARTICLE 4(1)

WHEREAS Test Valley Borough Council, being the appropriate local planning authority within the meaning of article 4(5) of the Town and Country Planning (General Permitted Development) Order 2015, as amended ("the Order"), are satisfied that it is expedient that development of the descriptions set out in Schedules 1 and 2 below should not be carried out on the several parcels of land (referred to collectively in this Direction as "the land") at Upper Clatford, Andover, Hampshire which are shown respectively edged red on the plan marked "Site Location Plan" annexed hereto and edged green on the plans marked LGS1, LGS 2, LGS 3 and LGS 4 annexed hereto, unless planning permission is granted on an application made under Part III of the Town and Country Planning Act 1990, as amended.


NOW THEREFORE the said Council, in pursuance of the power conferred on them by article 4(1) of the Order, hereby direct that the permission granted by article 3 of the Order shall not apply to development on the land of the descriptions set out in Schedules 1 and 2 below.

SCHEDULE 1

The use of land, other than a building, as a caravan site in the circumstances specified in paragraphs 2 to 10 of Schedule 1 to the Caravan Sites and Control of Development Act 1960, but in relation to those mentioned in paragraph 10 not including use for winter quarters, being development within Class A of Part 5 of Schedule 2 to the Order and not being development within any other Class

SCHEDULE 2

The use of land by members of a recreational organisation (being an organisation holding a certificate of exemption under s269 of the Public Health Act 1936) for the purposes of recreation or instruction, and the erection or placing of tents on the land for the purposes of the use, being development within Class C of Part 5 of Schedule 2 to the Order and not being development within any other Class



Made under the Common Seal of TEST VALLEY BOROUGH COUNCIL this 25 day of September 2021

The Common Seal of the Council was affixed to this Direction in the presence of:-

Authorised Signatory

Head of Legal and Democratic Services
Karen Dunn

Confirmed under the Common Seal of TEST VALLEY BOROUGH OUNCIL this 23 Poday of Narch 2022

The Common Seal of the Council was affixed to this Direction in the presence of:-

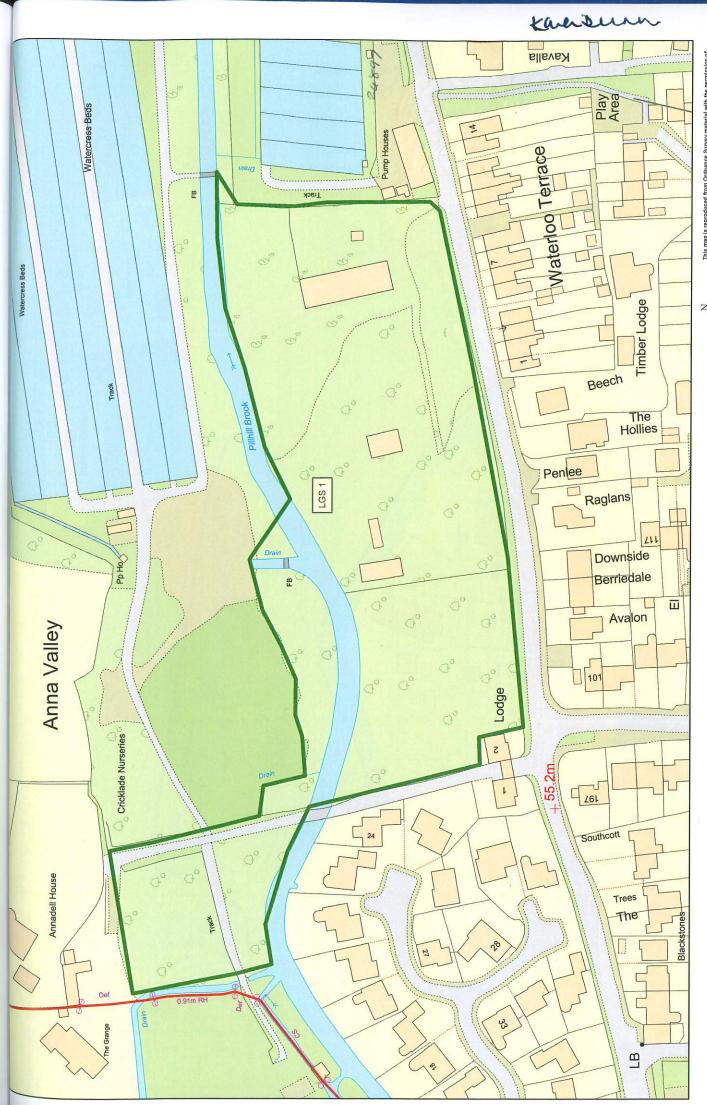
Authorised Signatory



Appendix C - Site Location Plan

zusal Kare Durar.

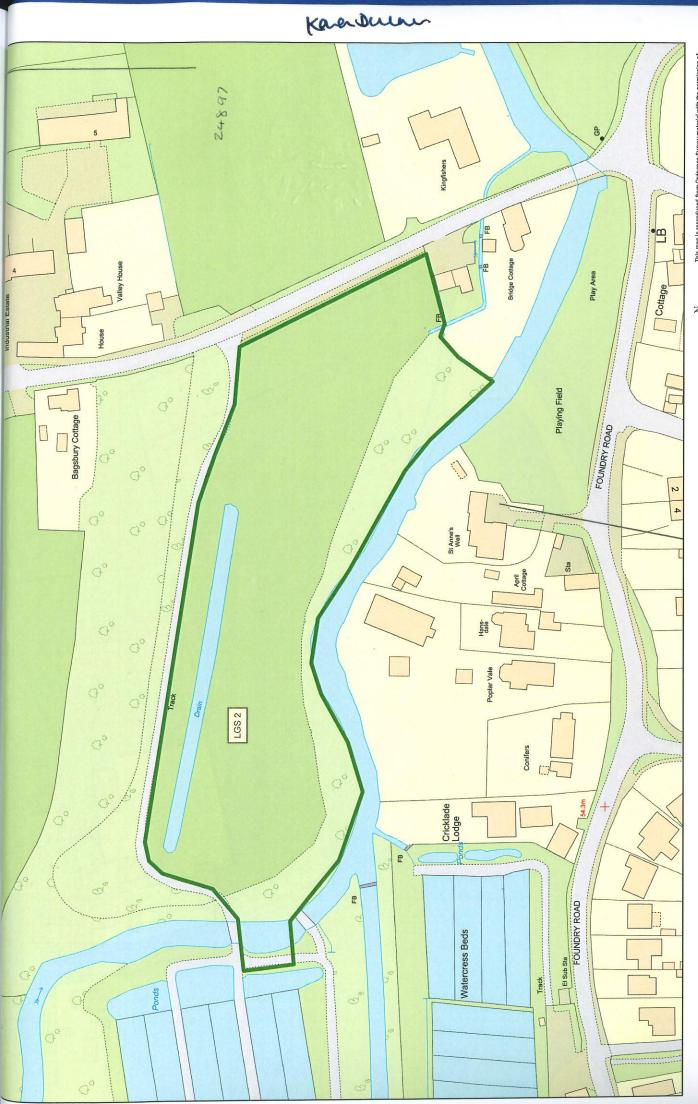




This map is reproduced from Ordnance Survey material with the permission of Ordnance Survey material with the permission of Ordnance Survey on behalf of the Controller of Her Majeaty's Stationary Office (c) Crown copyright.

Unauthorised reproduction infringes
Crown copyright and may lead to prosecution or Crown copyright and may lead to prosecution or leful proceedings.

Upper Cathorio Parish Council licence number 100069440



This map is reproduced from Ordnance Survey material with the permission of fordnance Survey on behalf of the Controller of Her Majesty's Stationary Office (c) Grown copyright.

Grown copyright.

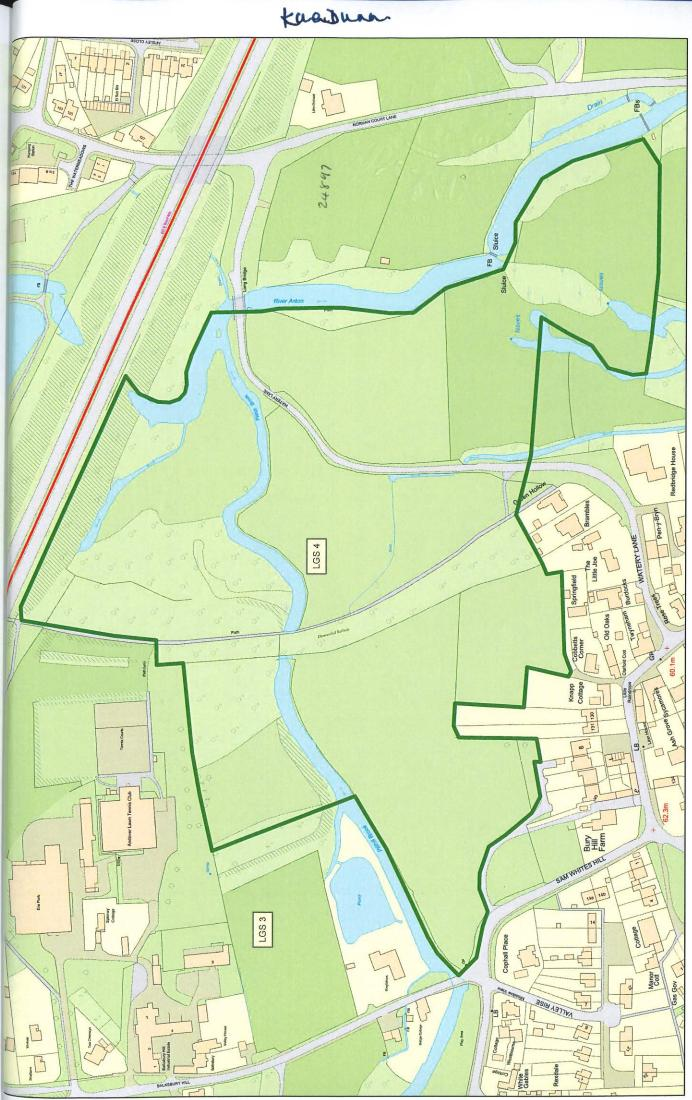
Grown copyright and may lead to prosecution or distributed and will proceeding the order of the Common partial and may lead to prosecution or disper Clarkot Parish Council licence number 100058140



Not to Scale Upper Cattor Park

This map is reproduced from Ordnance Survey material with the permission of Ordnance Survey on behalf of the Controller of Her Majesty's Stationary Office (c) Grown copyright.

Community of the production infringes community to the Community of the Community of the Community of the Community of the Community Stationary Ordnance (c) of the proceeding that the Community Station of the Community Station of Community Stationary Stationary Community S



This map is reproduced from Ordnance Survey material with the permission of Ordnance Survey on behalf of the Controller of Her Majesty's Stationary Office (e) Crown copyright. Crown copyright. Crown copyright community of the Crown copyright and may lead to prosecution or Crown copyright and may lead to prosecution or Upper Cathor of Parish Council Ilcence number 100058140

Ordnance
Crown col
Unauthorl
Crown col
Crown col
Crown col
Clown c