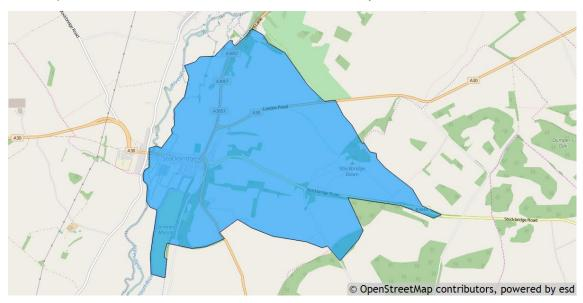
Stockbridge parish profile

This profile provides a summary of the latest available information on the demographic make-up of the Stockbridge parish within Test Valley. It looks at information on topics such as the population structure, economic, housing, health and educational information for the parish.

Stockbridge is one of the 59 parishes in Test Valley. It has an area of 587 hectares which represents 0.9% of the total area of Test Valley.



Elected representatives

Hampshire County Councillor

CIIr Andrew Gibson

Home: 01264 861138 Office: 01264 861087 Mobile: 07802 878248

Email: andrew.gibson@hants.gov.uk

Stockbridge Parish Council Chairman

CIIr Richard Foord

Home: 01264 810648

Email: <u>imfoordandson@tiscali.co.uk</u>

Test Valley Borough Councillors

CIIr Peter Boulton

Home: 01794 301212 Mobile: 07527 075219

Email: cllrpboulton@testvalley.gov.uk

CIIr Daniel Busk

Home: 01794 388389 Mobile: 07752 070225

Email: cllrdbusk@testvalley.gov.uk

Stockbridge Parish Council Clerk

Mr Michael Mortimer

Mobile: 07899 803291

Email:

stockbridgeparishcouncil@gmail.com





Residents

The estimated 2016 population of Stockbridge parish is 559. This is expected to increase slightly by 2021 to 562 (a rise of 0.5%).

Stockbridge's resident population is 50.8% female and 49.2% male.

Young people (0-19) currently make up 13.6% of Stockbridge's population; this is expected to increase slightly to 14.2% by 2021.

Young adults (20-39) currently make up 20.0% of the parish's population; this is expected to rise to 22.1% by 2021.

Middle aged residents (40-64) currently account for 32.2% of Stockbridge's population; this is expected to fall to 27.9% by 2021.

Those **aged 65 and over** make up 34.2% of the parish's population; this is expected to rise to 35.8% by 2021.

Those **aged 85 and over** currently represent 6.8% of the population; this is expected to increase slightly to 7.7% by 2021.

Age of parish population

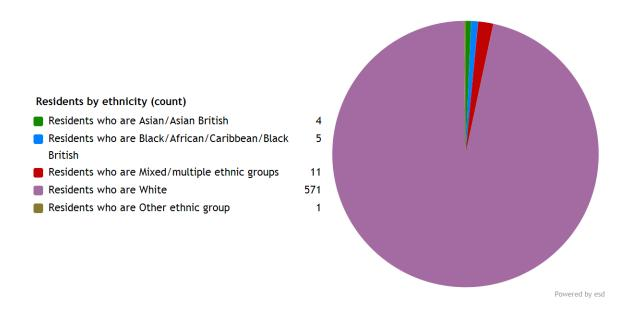




Ethnicity

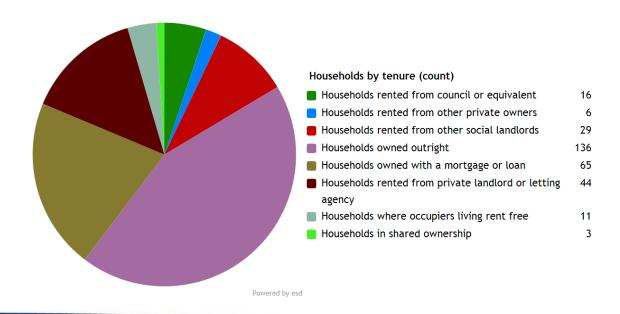
The largest ethnic group in Stockbridge is "White" at 96.5% of the parish's population. That compares with a figure of 95.9% for Test Valley as a whole and 95.0% for Hampshire.

The second largest ethnic group (1.9%) is "Mixed/multiple ethnic groups". That compares with 1.3% for Test Valley as a whole and 1.4% for Hampshire.



Households

Stockbridge parish has **310 households**, which represent 0.7% of Test Valley's 47,626 households. The household split by tenure is shown below (tenure refers to the financial arrangements under which a home is occupied).



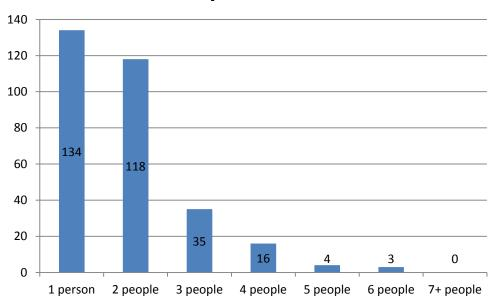




The majority of properties (64.8%) are **owned by those who live in them**. This is lower than the Test Valley average of 70.4%.

16.1% of Stockbridge households are **privately rented**, and 14.5% are **socially rented**. This compares to 12.9% and 14.4% respectively across Test Valley.

Households by number of residents



43.2% of Stockbridge's households are occupied by one person, and 38.1% by two people. 18.7% of the parish's households are occupied by more than two people.

Stockbridge has 13 households with **dependent children aged 0 to** 4. That represents 4.2% of the parish's households.

45 households in the parish have **dependent children of all ages**. That represents 14.5% of the parish's households.

House prices

According to Zoopla, the average house price in Stockbridge (as of March 2016) is £661,480. This has increased by 21.0% in the last five years.

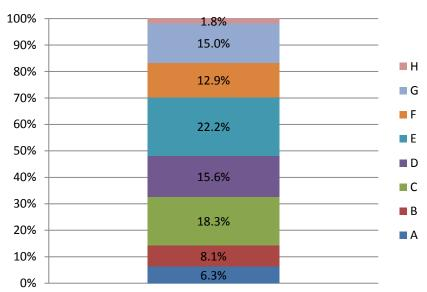
It is estimated that **39.4% of households in central rural Test Valley cannot afford to buy a private property**. The central rural area includes the wards of Broughton and Stockbridge, Blackwater, Dun Valley, and Stockbridge and Michelmersh.





Council Tax Bands





14.4% of Stockbridge properties are at the **lower** end of the property market (Bands A and B). This compares to 22.2% for Test Valley as a whole.

56.1% of the parish's properties are in the **middle** range of the property market (Bands C to E). This compares to 60.8% across the whole borough.

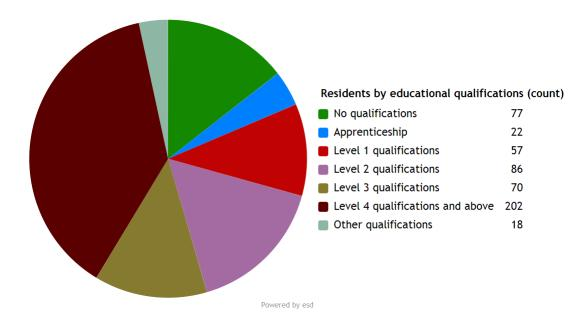
29.7% of Stockbridge's properties are at the **higher** end of the property market (Bands F to H). This compares to 17.1% of all Test Valley properties.





Education

34.1% of Stockbridge's residents have achieved **level 4 qualifications** and above compared to 30.5% in Test Valley as a whole. 13.0% of Stockbridge's residents have **no qualifications** compared to 18.4% in Test Valley.



No qualifications	No academic or professional qualifications.
Level 1	1+O level passes, 1+CSE/GCSE any grades, NVQ level 1, Basic/Essential skills, NVQ Level 1.
Level 2	5+O level passes, 5+GCSEs (grades A*-C), 1 A level, 2-3 AS levels, City and Guilds Craft, NVQ level 2.
Level 3	2+A levels, Higher School Certificate, NVQ level 3, City and Guilds Advanced Craft, BTEC National.
Level 4/5	Degree (e.g. BA, BSc) higher degree (e.g. MA,PhD, PGCE), NVQ levels 4 and 5, qualified teacher, nurse or accountant status, BTEC Higher.
Other qualification	Level unknown, vocational/work-related qualifications, foreign qualifications.



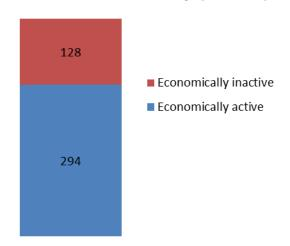


Employment

69.7% of Stockbridge residents aged 16-74 are **economically active**, compared to 73.4% of Test Valley residents. This includes people in full, part and self-employment, those who are actively seeking a job, and full-time students.

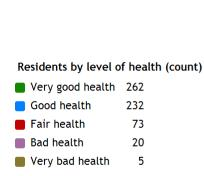
The remaining 30.3% of residents aged 16-74 are **economically inactive**, compared to 26.6% of Test Valley residents. This includes people who are retired, long-term sick or disabled, or who look after the home and family.

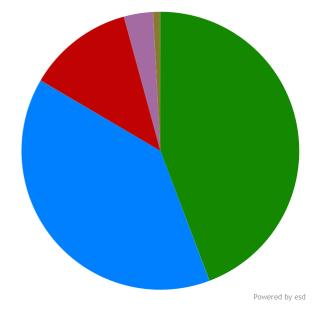
Economic activity (count)



Health

Stockbridge has 20 (3.4%) residents that report being in **bad health** and 5 (0.8%) residents that report being in **very bad health**.









Community plans

Stockbridge has a **Village Design Statement** which was adopted by Test Valley Borough Council in April 2003 as Supplementary Planning Guidance.

The advisory document aims to draw attention to what is special about Stockbridge and to the features that give it a unique character. The aim is to give residents a say in the future of their village, to offer guidelines on conserving its particular qualities and addressing any current concerns, and to contribute towards the improvement of rural design in general.

This document is available on the Council's website at the following page:

http://bit.ly/2dB4NHJ

Details of any community planning exercises your parish is undertaking can be added here. Please get in touch with the Policy Team at the email address below and we will be more than happy to add information at your request.

Local facilities

Food stores	Yes
Other shops	Yes
Primary schools	Stockbridge Primary School
Secondary schools	Test Valley Secondary School
Health facilities	GP
Leisure facilities	Allotments Recreation ground
Public houses	The Vine Inn The Greyhound Inn The Three Cups The White Hart Inn The Grosvenor
Community facilities	Kent Hill Hall Scout Hut Town Hall
Churches	St Thomas More Church St Peter's Church
Local recycling centres	The White Hart Inn





Public and community transport

Wheelers 15 bus service

A bus service between Andover and Stockbridge stopping at various villages in Northern Test Valley.

More information can be found here:

http://bit.ly/2eADOs6

Andover Dial-a-Ride

Offers a weekly shopping trip for anyone who has difficulty using public transport or lives more than 400m from a bus stop.

More information can be found here:

http://bit.ly/2ezKzud

Stockbridge Neighbourcare

A scheme based upon a volunteer driver who will take residents to GP and hospital appointments, shopping visits.

More information can be found here:

http://bit.ly/2eJJgdg

Taxi share service 54

Passengers must pre-book and are picked up from their local bus stop.

Please phone 01962 846786

More information can be found online at:

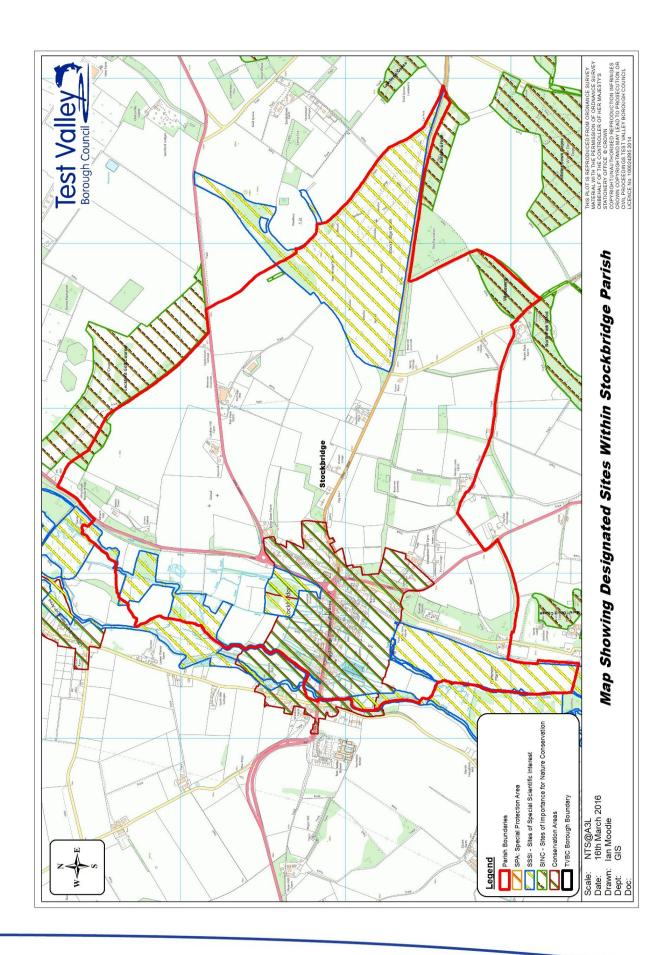
http://bit.ly/2edGDCp

Further community transport information for Test Valley can be found on Hampshire County Council's website:

http://bit.ly/2ecJuLK











Additional information

The information in this profile has been prepared by Test Valley Borough Council's Policy Team in partnership with the Local Government Association. If you would like further information, please contact the Policy Team on 01264 368000 or policyteam@testvalley.gov.uk, and we will be happy to work with you to provide a more detailed profile.

This profile contains key information for you to use to contribute to the development of a Neighbourhood Plan or other community project. If you know of any additional information about the parish that may be of use (for example, information on local facilities) please get in touch and we will endeavor to work with you to add to or change the profile.

Please note that most of the data featured in this profile is taken from the 2011 Census, whilst the population data is taken from Hampshire County Council's 2016 Small Area Population Forecast. Therefore, there is some discrepancy in population figures.



