Grateley Parish Profile



2021

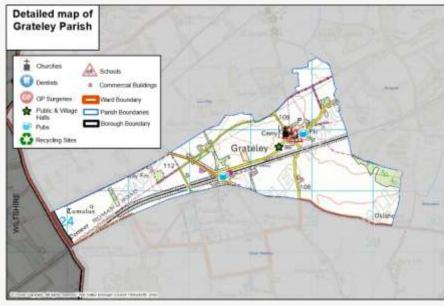




Grateley Parish Profile

This profile provides a summary of the latest available information on the demographic make-up of the parish of Grateley within Test Valley. It looks at information on topics such as the population structure, economic, housing, health and educational information for the parish.

Grateley is one of the Test Valley's fifty-nine parishes. It has an area of **627.82** hectares which represents **1.00**% of the total area of Test Valley; in terms of size, **Grateley** is Test Valley's **forty-second largest** parish. The parish's population is **664** and its population density is **1.06** people per hectare, which is substantially lower than the borough's average population density of **2.10** people per hectare.



Census Data

Some of the data used in this profile is taken from the 2011 Census; where this is the case, this is clearly labelled. Though this data is from several years ago, the breadth and volume of information the Census collects means it remains a valuable source of data and a reasonable indication of current trends. Data from the 2021 Census will be released by the Office for National Statistics in 2022/3. When this happens, this profile will be updated and circulated to Councillors.

Elected Representatives

Hampshire County Councillor

Councillor Christopher Donnelly

Division: Andover West

Email: chris.donnelly@hants.gov.uk

Telephone: 07738 289858

Test Valley Borough Councillor

Councillor David Coole

Ward: Anna

Email: cllrdcoole@testvalley.gov.uk

Telephone: 07976 565 470

Councillor Maureen Flood

Ward: Anna

Email: cllrdcoole@testvalley.gov.uk

Telephone: 01264 710 790

Grateley Parish Council

Chairman: Keith Smith

Email: smithkeith782@gmail.com

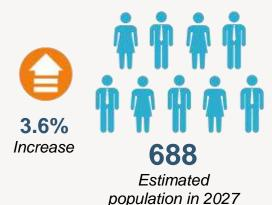
Clerk: Richard Waterman

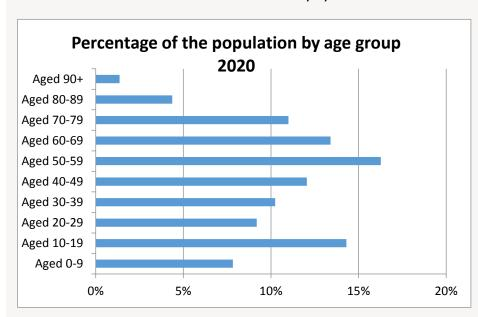
Email: Richard.waterman150@btinternet.com

Telephone: 01264 772460

Population









0.50% of Test Valley's population

Age breakdown

At 22.1% Grateley has a larger percentage of **young people** (aged 0-19) than the borough average of 22.8%. By 2027, the proportion of young people will increase to 23.3% and will be 0.3% higher than the borough average.

At 19.4%, Grateley has a smaller amount of **young adults** (aged 20-39) than the wider borough at 19.9%. The proportion of young adults living in the parish is expected to decrease by 1.3% between 2020 and 2027, similar to a fall of 1.2% across the borough.

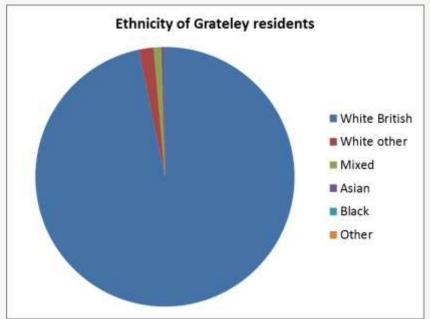
Middle aged residents (aged 40-69) constitute 41.7% of Grateley's population, which is higher than the borough average of 40.2%. This is forecast to decrease to 39.2% by 2027, 0.4% below the borough average.

At 16.7%, Grateley has a slightly lower percentage of those **aged 70 and over**, 0.5% below the borough average. By 2027 this percentage is forecast to increase by 2.6%, a faster rate compared to the forecasted increase of 1.5% for the borough as a whole.

Population Data

This population data is taken from the Small Area Population Forecasts (SAPF), provided by Hampshire County Council. Further information on this is available online at: https://www.hants.gov.uk/landplanningandenvironment/facts-figures/population/estimates-forecasts.

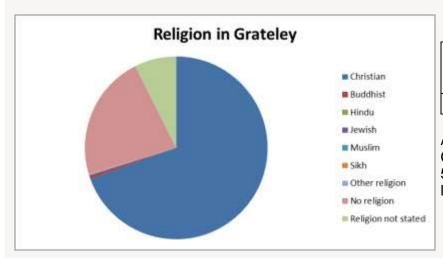
Ethnicity



White British White oth		Mixed/multiple ethnic groups	Asian	Black	Other
96.7%	1.9%	0.9%	0.5%	0.0%	0.0%

The graph shows the ethnic groups within Grateley by percentage. In the 2011 Census, 96.7% of Grateley's population identified as White British. This is slightly higher the borough average of 93.1%. Grateley's level of ethnic diversity is also lower than England as a whole, where only 79.8% of the population are White British.

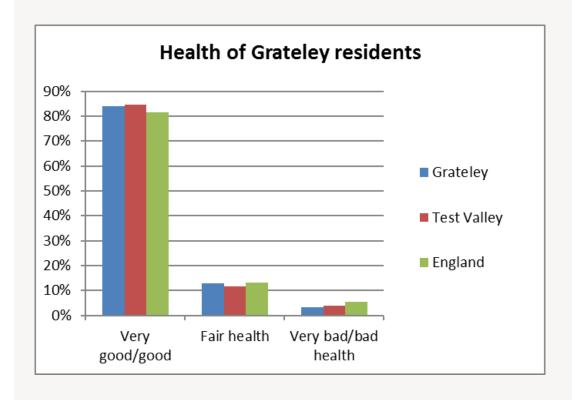
Religion



Christian	Buddhist	Hindu	Jewish	Muslim	Sikh	Other religion	No religion	Religion not stated
69.5%	0.6%	0.0%	0.0%	0.0%	0.0%	0.3%	22.2%	7.4%

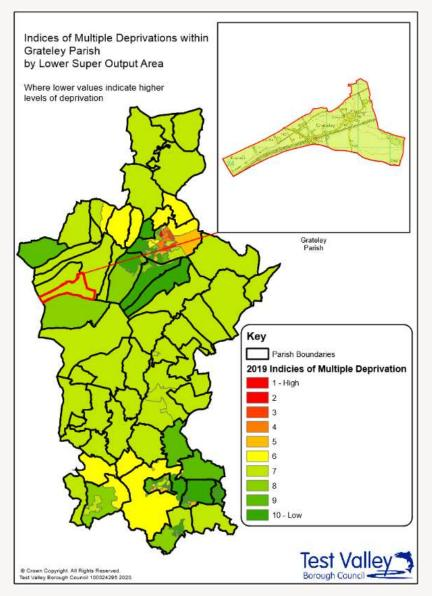
At the 2011 Census, the majority of Grateley residents (69.5%) classified themselves as Christian, which is higher than both the borough average of 65.7% and English average of 59.8%. The next largest group are those that say they have No Religion (22.2%) which is lower than both the Test Valley average (25.1%) and the English average (27.7%).

Health



1.5% of Grateley residents are long-term sick or disabled (2011 Census)

Deprivation



The English Index of Multiple Deprivation 2019 is designed to identify areas where communities lack resources and are in need. To do this, seven factors are considered, which are:

- income deprivation;
- employment deprivation;
- education, skills and training deprivation;
- health deprivation and disability;
- crime:
- barriers to housing and services;
- living environment deprivation.

Areas are scored on each of these factors, and ranked nationally from least deprived to most deprived.

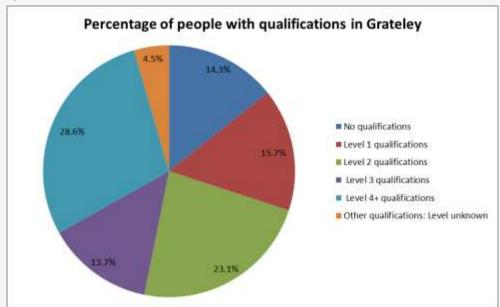
This map shows the deprivation scores for parish of Grateley against all areas in Test Valley. Of 32,844 areas ranked across the country, Grateley ranks 20,082nd, this puts the parish in the **30%** of **least deprived** areas in the country.

More specifically, Grateley ranks in the top 10% of most deprived areas when it comes to physical proximity of local services. The parish is are also in the top 20% of most deprived areas for their 'indoors' living environment; this is defined by the amount of houses with central heating as well as the proportion of social and private houses that are in a poor condition (as defined by the Decent Homes Standard).

Further information about the Ministry of Housing, Communities and Local Government 2019 English Indices of Deprivation is available online at: https://www.gov.uk/government/statistics/english-indices-of-deprivation-2019

Education and employment

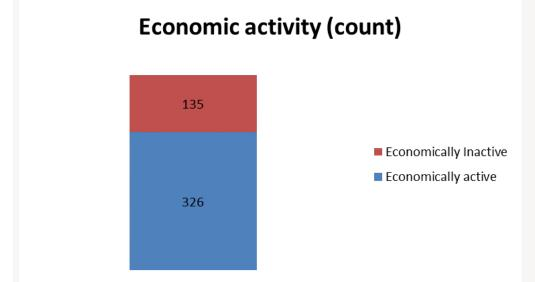
Qualifications



No qualifications	No academic or professional qualifications.
Lavel 4	1+'O' level passes, 1+CSE/GCSE any grades,
Level 1	NVQ level 1, Basic/Essential skills, NVQ Level 1.
	5+'O' level passes, 5+GCSEs (grades A*-C) 1 A
Level 2	level/2-3 AS levels. City and Guilds Craft,
	Apprenticeship, NVQ level 2.
	2+'A' levels, Higher School certificate, NVQ level
Level 3	3, City and Guilds Advanced Craft, BTEC
	National.
	Degree (for example BA, BSc) higher degree (for
Level 4/5	example Master's, PhD, PGCE), NVQ levels 4
	and 5, Qualified Teacher status, Nurse or
	Accountancy. BTEC Higher level.
Other	Level unknown, vocational/work-related
qualification	Qualifications, Foreign qualifications.

The pie chart shows the qualifications gained by Grateley residents aged 16-74 years, according to the 2011 Census. 81.1% of people living in Grateley have at least one GCSE or equivalent qualification, a figure which is higher than the Test Valley average of 77.6%. Additionally, 4.5% of residents have an unknown qualification, which is lower than the borough average. This means that 14.3% of Grateley residents between 16 and 74 have no academic, vocational or professional qualifications, which is 4.1% lower than the borough average. In addition, 28.6% of Grateley residents have a level 4 qualification or above, which is equivalent to at least an undergraduate degree. This is slightly lower than the borough average of 30.5%.

Economic Activity



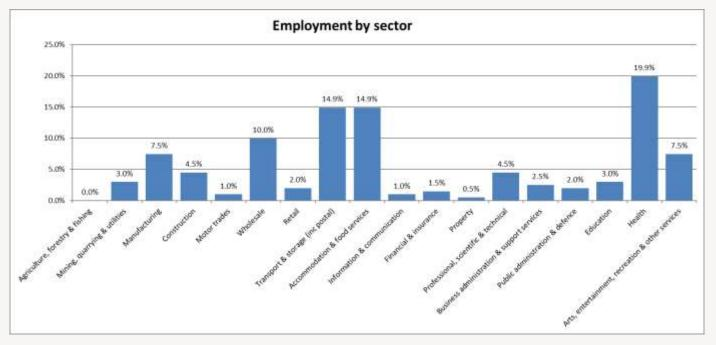
According to the 2011 Census, 70.7% of Grateley residents aged 16-74 are economically active, lower than Test Valley as a whole where the figure is 73.4% of residents. This includes people in full-, part- and self-employment, those who are actively seeking a job, and full-time students.

The remaining 29.3% of residents aged 16-74 are economically inactive, compared to 26.6% of Test Valley residents. This includes people who are retired, long-term sick or disabled, or who look after the home and family.

Employment by sector

Following the Local Government Boundary Commission for England (LGBCE) review in 2017, new Ward and Parish boundaries have been introduced in Test Valley. Hence, this information has been produced on a 'best fit' basis, it's not an exact representation of Grateley but provides as good an indication as is currently feasible.

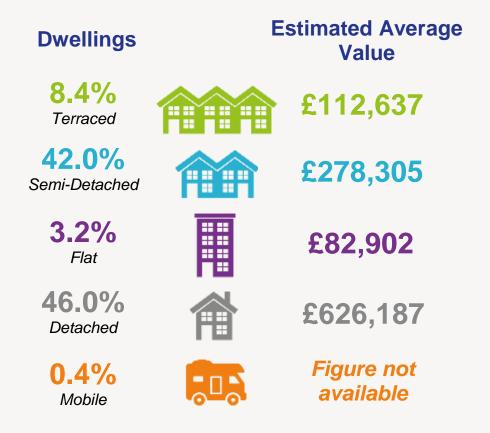
This data is taken from the 2018 UK Business Register and Employment Survey which is produced by the Office for National Statistics (ONS). This dataset relies upon a sample of 85,000 businesses across the country, from which these estimates are modelled. As such, there will be some sampling variability which result in the quality of the estimates deteriorating for smaller geographies. A better indication will be available from the 2021 Census which will be available in 2022/3; once this data is released, this profile will be updated and circulated to Borough and Parish Councillors.



This graph shows the percentage of the workforce by sector, according latest Business Register and Employment Survey in 2018. The largest sector employing people in Grateley is Health (19.9%). In joint second-place are Transport and Storage and Accommodation and Services (both 14.9%). Finally, the third largest sector is Wholesale (10.0%).

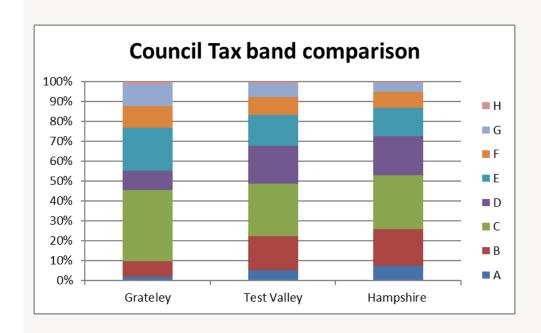
Properties

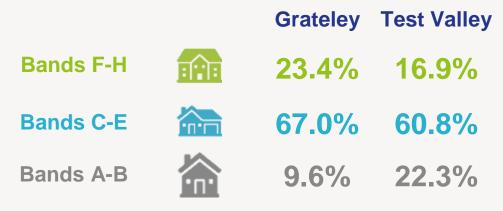
Total number of properties 261

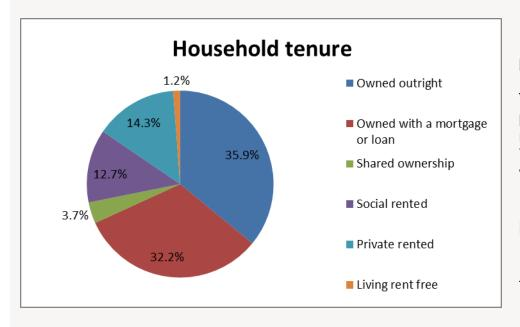


According to Zoopla estimates, the average value of a property in Grateley in 2021 is £485,162. This is an increase of 12.75% over the past 5 years and makes Grateley the thirty-ninth most expensive parish in Test Valley.

In Hampshire, the average value of a property is £381,137 (a 12% rise in 5 years) whilst in South East England, the average is £424,800 (an 11% rise in 5 years).







Household tenure refers to the financial arrangements under which people occupy their homes and is taken from the 2011 Census.

This pie chart depicts the tenure of households in Grateley. 68.2% of people in Grateley live in a property which they own outright or with a mortgage or loan. This is lower than the average for Test Valley, which is 70.3%, but slightly higher than the average for the South East of England, which is 67.6%.

- 12.7% of residents rent their property from a Housing Association, which is slightly lower than the borough average of 14.4%.
- 14.3% of residents privately rent their property; this figure is higher than the borough average of 12.9%. Similarly, 12.7 of residents

Community facilities

Within Grateley there are a range of community facilities including Grateley Village Hall, The Plough Inn pub and St Leonard's Church.

The parish has a primary school, Grateley Primary School, which serves both Grateley and surrounding parishes whilst the closest GP surgeries are located in either Tidworth or Andover. The parish has its own railway station, Grateley, which is on the West of England Mainline, linking London Waterloo to the West Country.



Community plans

Details of any community planning exercises your parish is undertaking can be added here. Please get in touch with the Policy Team at the email address below and we will be more than happy to add information at your request.

Test Valley Borough Council – Policy Team

The information in this profile has been prepared by Test Valley Borough Council's Policy Team. If you have any further queries or would like to talk to us about other information you would like to see then please contact one of the Policy Team who will be happy to help:

policyteam@testvalley.gov.uk

Hollie French Senior Policy Officer

James Hill Policy Officer

Halil Coskun Policy Officer

