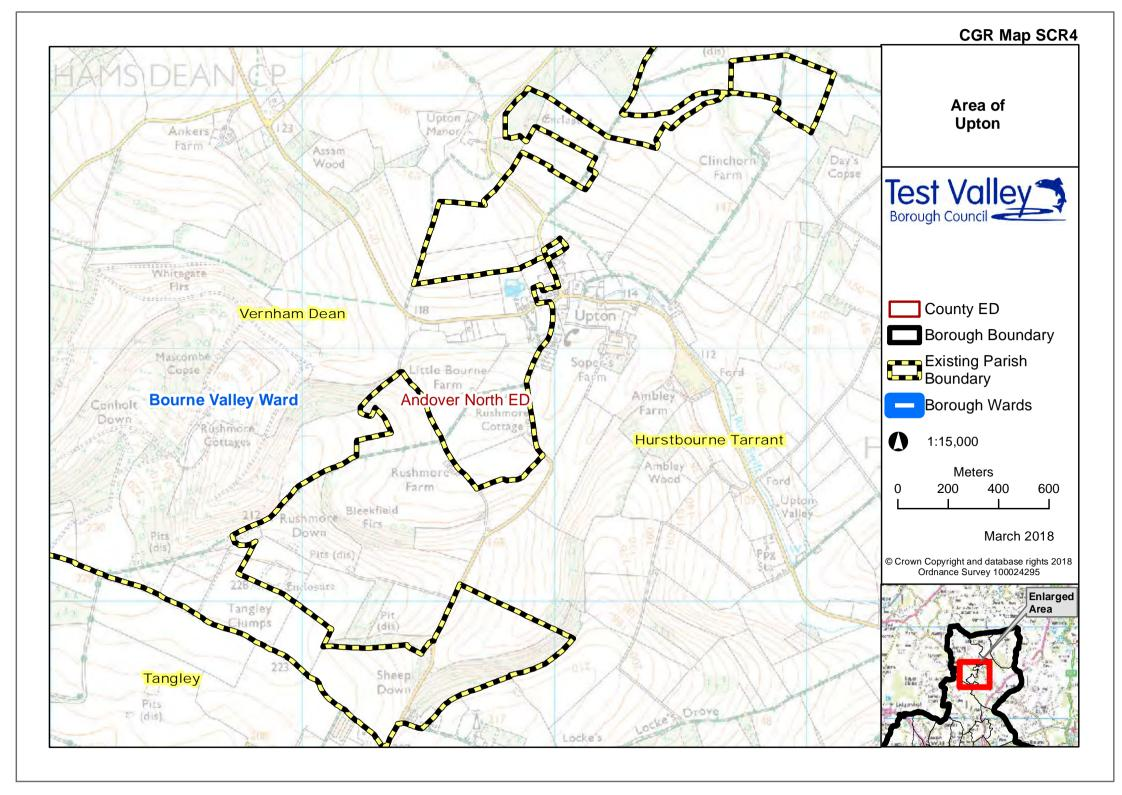
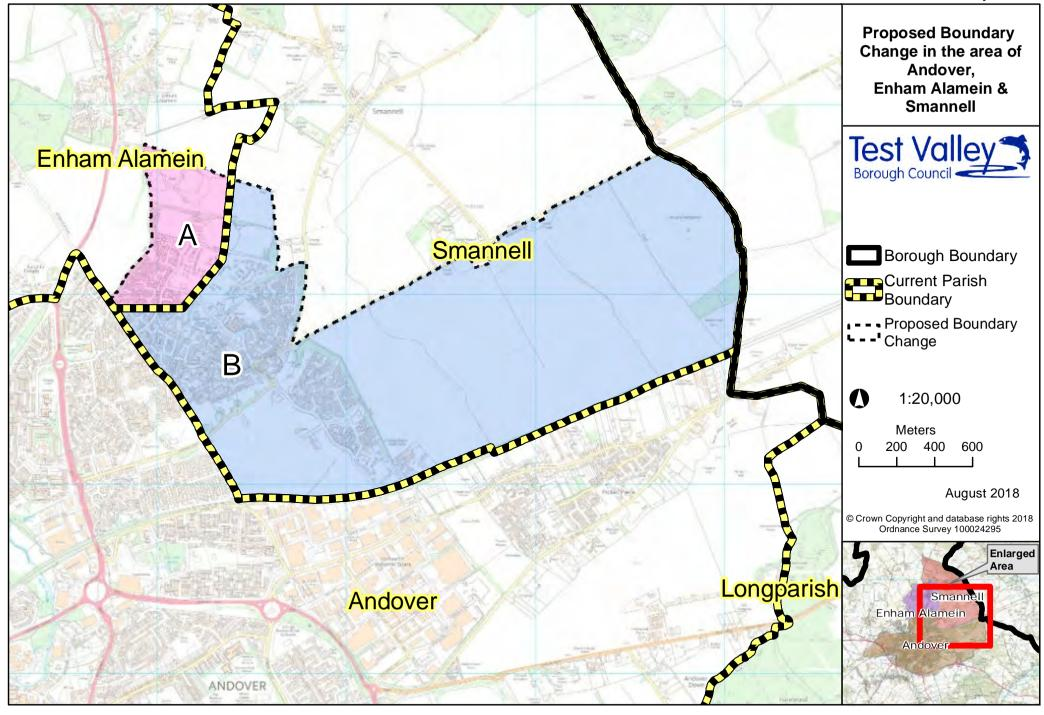
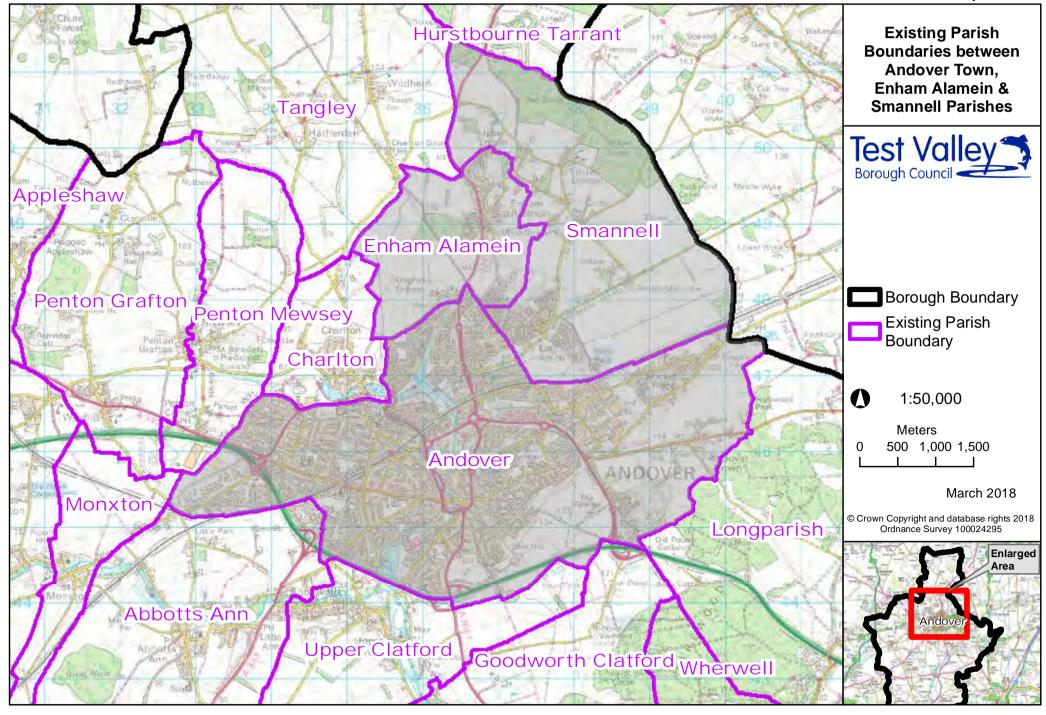
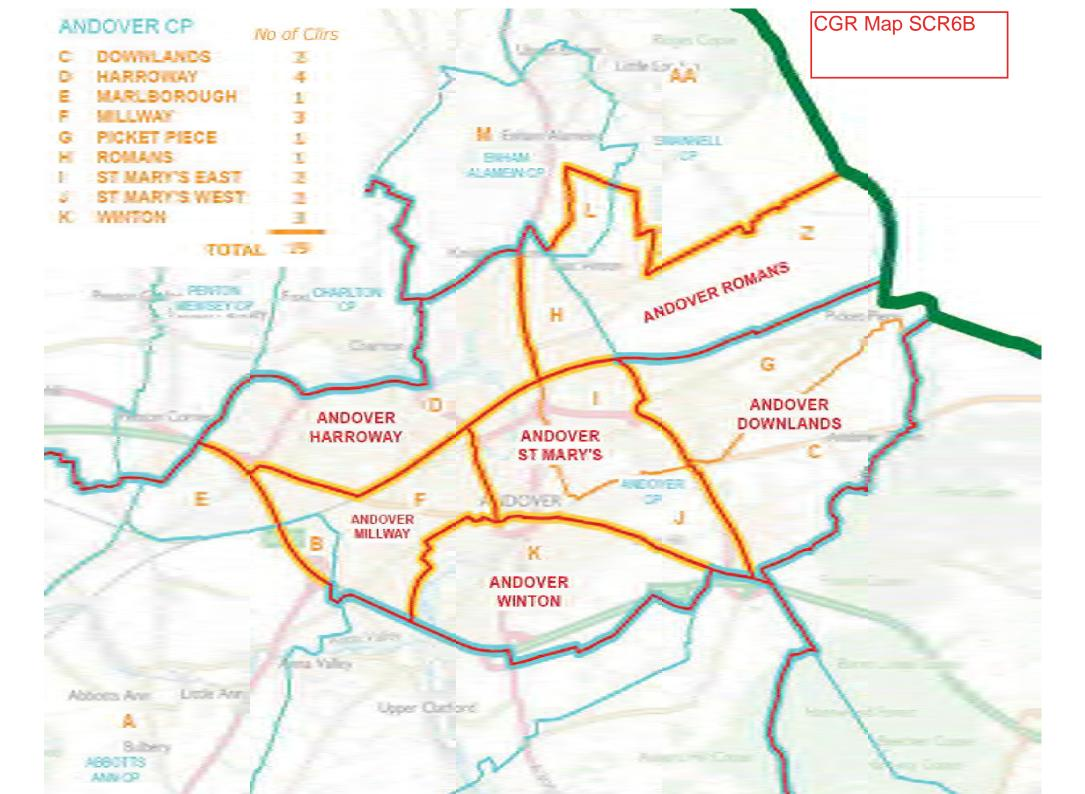
**CGR Map SCR XI** East End Highciere Ecchinswell East Easton Grafton Grafton Royal Marten Lithourne Oxemion Whithway Wexcombe. 162 Kingsclere Laston **Current Parishes** Old Bürahclere Highelere mansworth fulcombe (North) Enghnre Castle Sydmonton Brunton Maydown Beacon Aughton THE Faston Collingbourne Test Valley
Borough Council Kingston Collingbourne Hurstbourne Tarrant Upper Chute Chute 5 Dureis varleigh Litchfield Rinley guver Chute Tangley Castle Ludgershall Duidh Sidbrare Bourrie Smannell Perham Do Enham Alamein Tidworth Borough Boundary Tidwort Laverstoke Fyfield Kimpton rstbourne Whitehurch **Existing Parish** Kimpton Boundary Thruxton Hon Shipton Bellinger Andover Pattord 1:153,000 Anna Longparish Amport Meters Upper Clastord Quartey Bulford Camp 2,000 4,000 6,000 Lower Buil Grateley March 2018 Ion Scotney Newton Wherwell Barton Stacey Palestine © Crown Copyright and database rights 2018 Ordnance Survey 100024295 Wonston Allington **Over Wallop** Enlarged scombe Stoke Sutton Over. Charity Scotney Leckfor Longstock Leckford South Idmiston **Nether Wallop** Wonston-Lopcumb Corner Stockbridge Warter Gunner Figshury. Down Worthy Middle Ring Kings Somborne Little Somborne **Broughton** Winterslow Buckholt

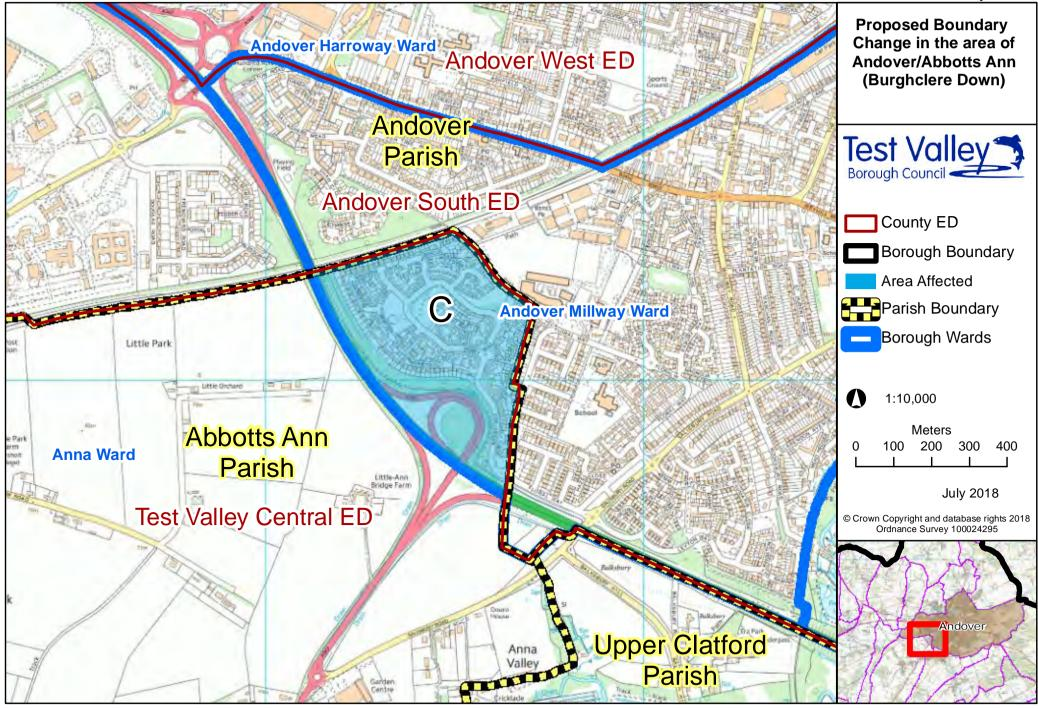
**CGR Map SCR XII** Goodworth Clattord Quarley Monxton Adoots Arm Grateley rtton Scotney Newton Wherwell Stac Barton Stacey Palestine Wonston **Current Parishes** Over Wallop (South) oscombe Stoke (Iper Charity Scotney Longstock Leckford South Idmiston Test Valley
Borough Council Worston: Nether Wallop Lopcomb Согон Stockbridge Will ter Bourna Morths Houghton Flasbury+ 162 Deway Middle Ring Winterslow Broughton Buckholt Firsdovm Headbunrne Littleton West Eastor Pitton Ashlev Farley Borough Boundary Kings Somborne **Existing Parish** East Frenchmoor West Dea Grimstead Boundary Chileen Standon Wast Oliver's **East Dean** Grimstead. 1:153,000 Battery addon Compton End Shawford. Hursley Meters Compton Whiteparish 2,000 4,000 6,000 Biarlinnlerfield English Ampfield II-Saints Twyford Abbotson Colden Newton. March 2018 Common Morgan's North Baddesley Vale Romsey Melchet Park And Plaitford © Crown Copyright and database rights 2018 Ordnance Survey 100024295 **Valley Parl** East Wellow Fisher's odfalls Wellow Pond Enlarged har ford Lover Bishopstoke Hamptworth Lodge Romsey Extra Hale Chilworth Fair Oak Nomansland Hor ton H odgreen Ower Branishaw Copythorne Portswood' Fritham

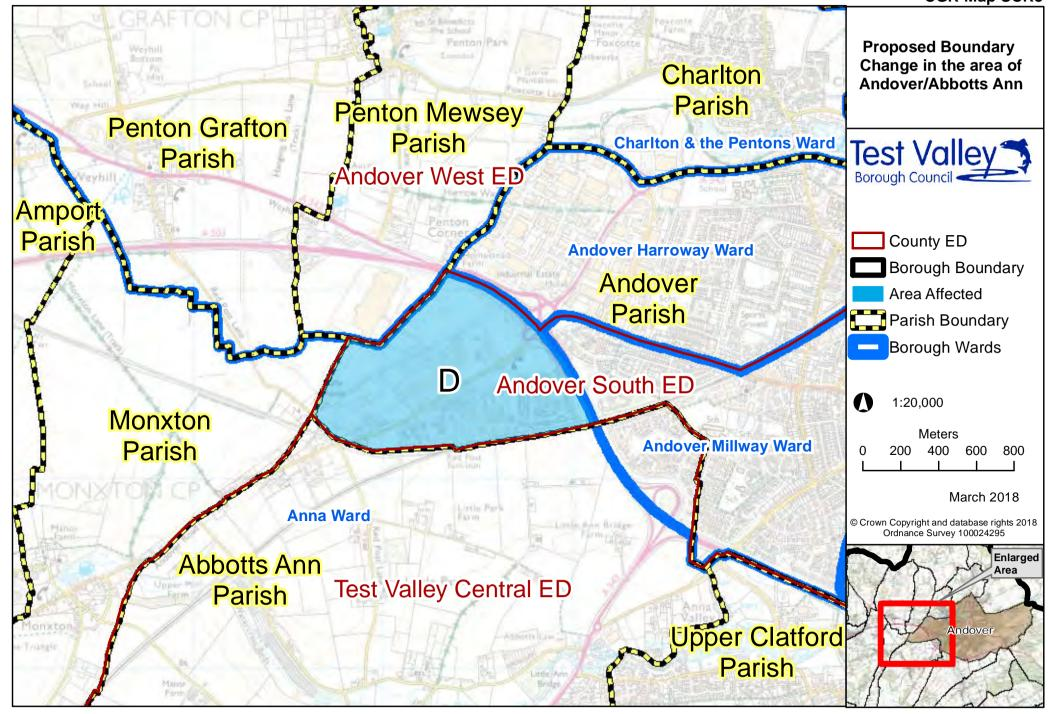


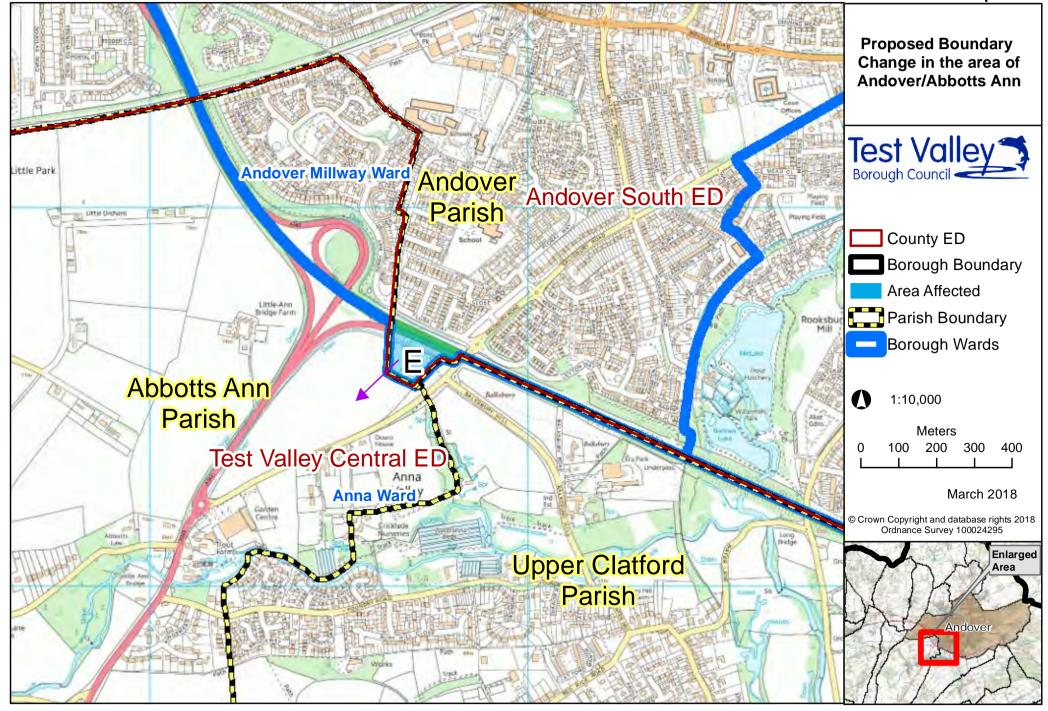


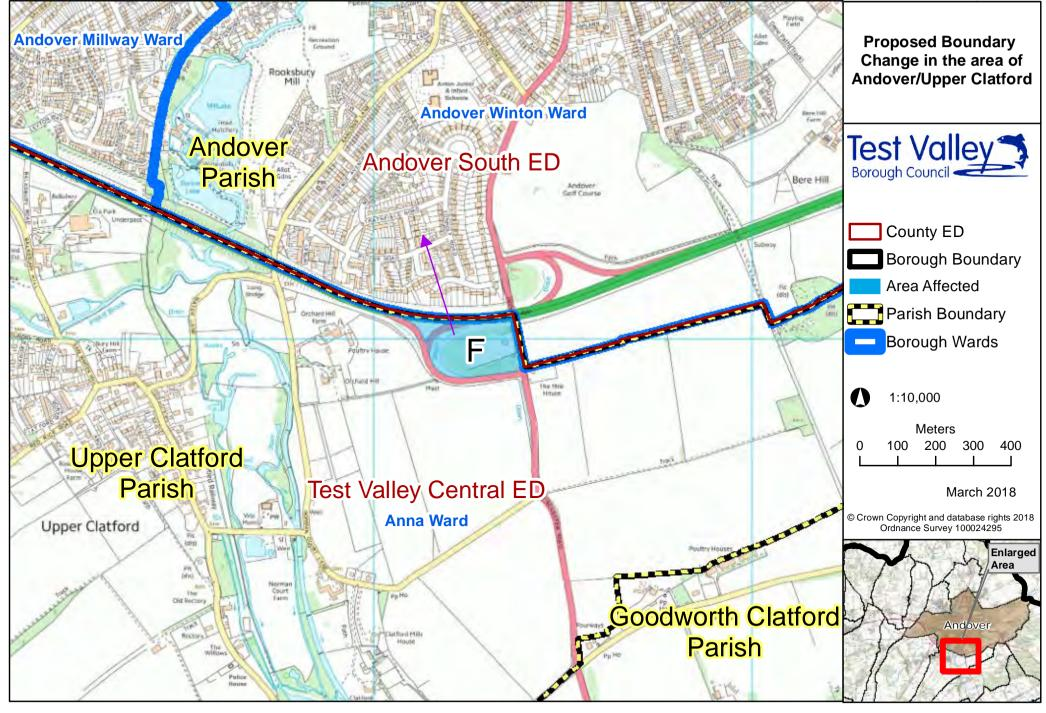


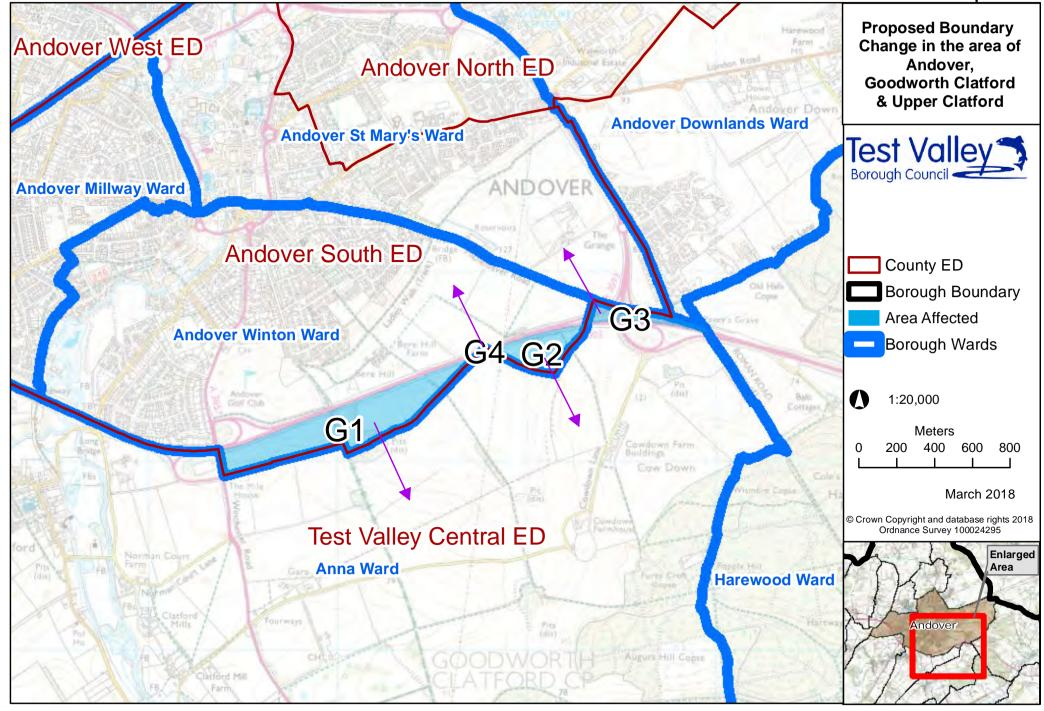




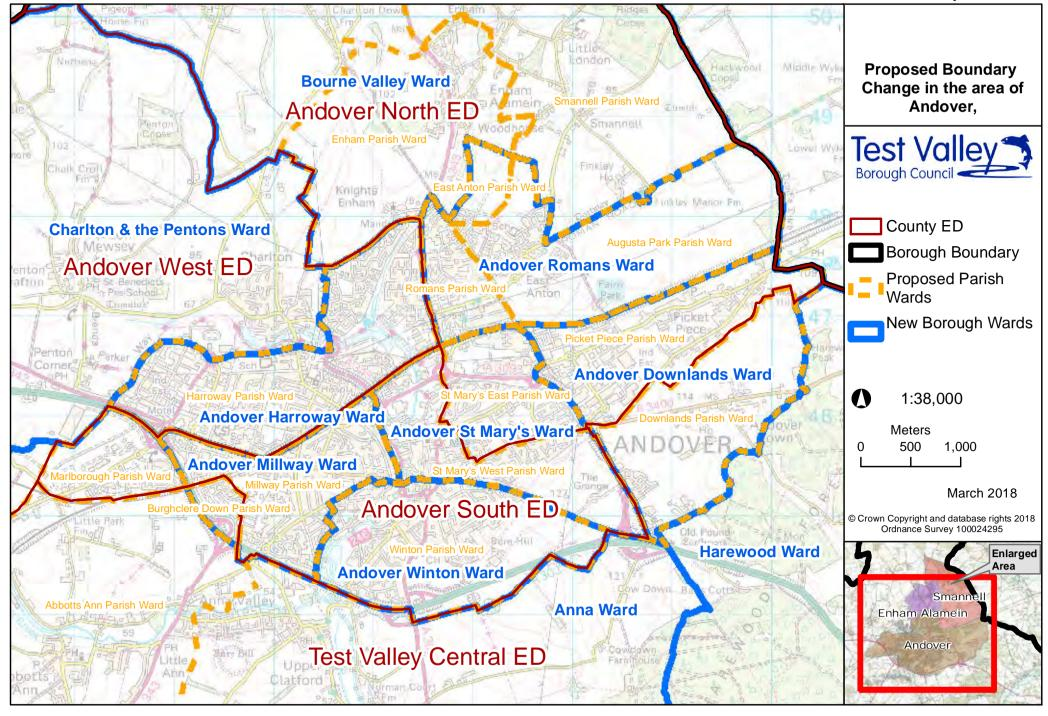


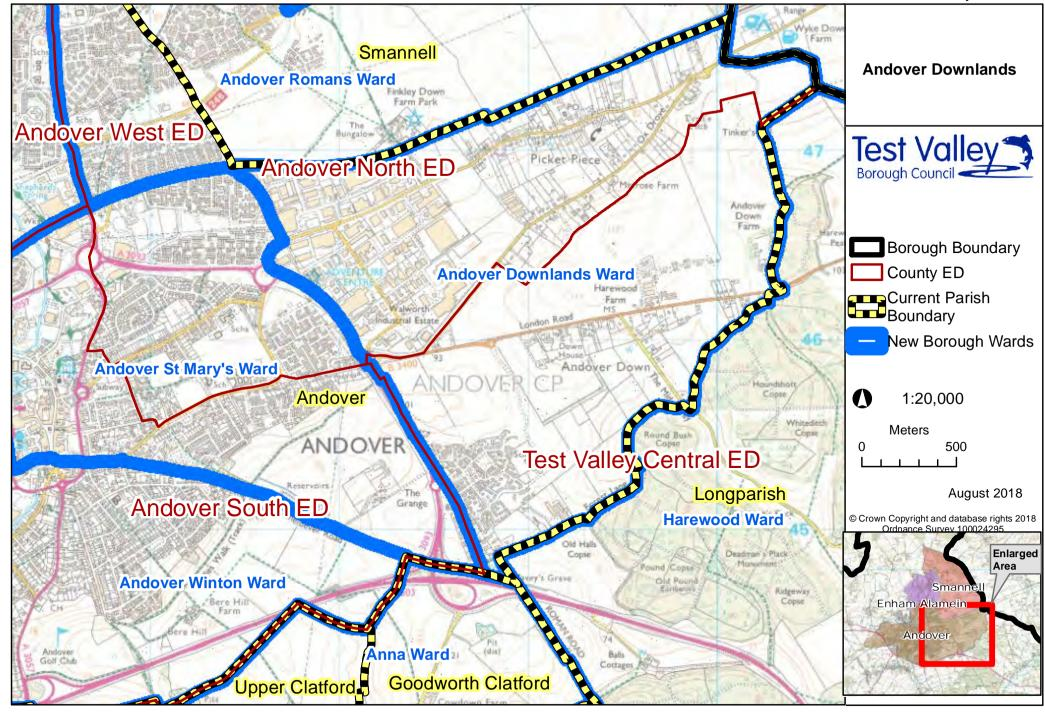


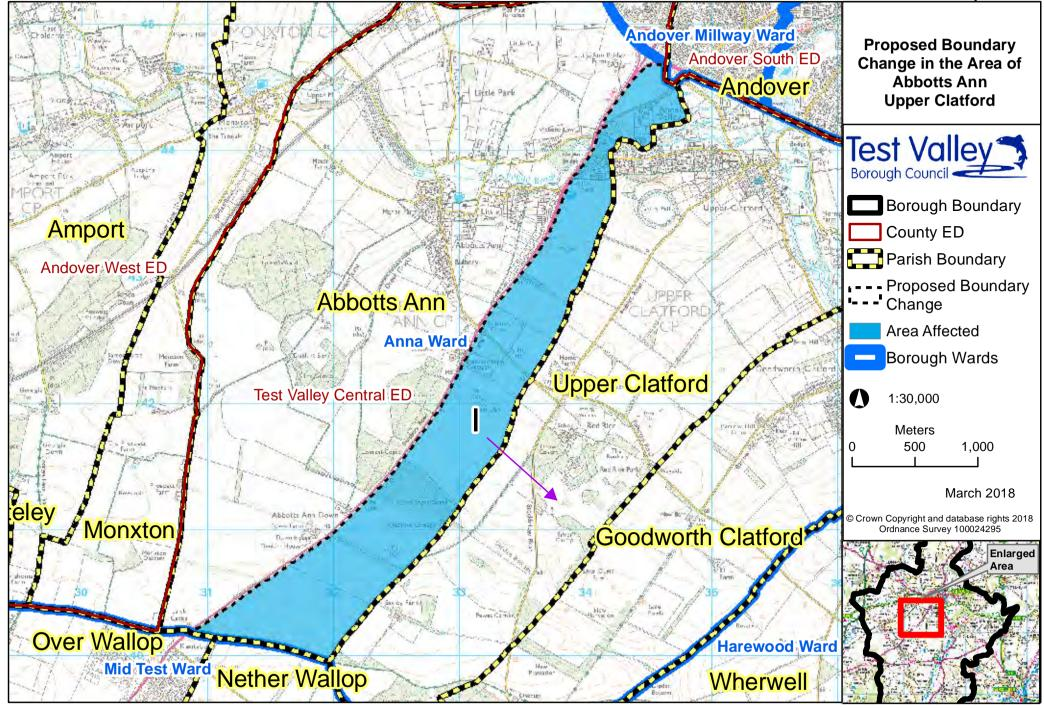




**CGR Map SCR12 Proposed Boundary** Osborne Change in the area of Andover Club Test Valley
Borough Council Andover Millway Ward 140.55 County ED Charles Dalton Borough Boundary Court Existing Parish Boundary Borough Wards ■ ■ ■ Proposed Boundary House H - - Change Andover South ED Area Affected 1:1,250 Meters Blue Hayes Depot 25 50 Garage BLUE HAYES CLOSE Gardner House March 2018 © Crown Copyright and database rights 2018 Ordnance Survey 100024295 **Andover Winton Ward** Enlarged

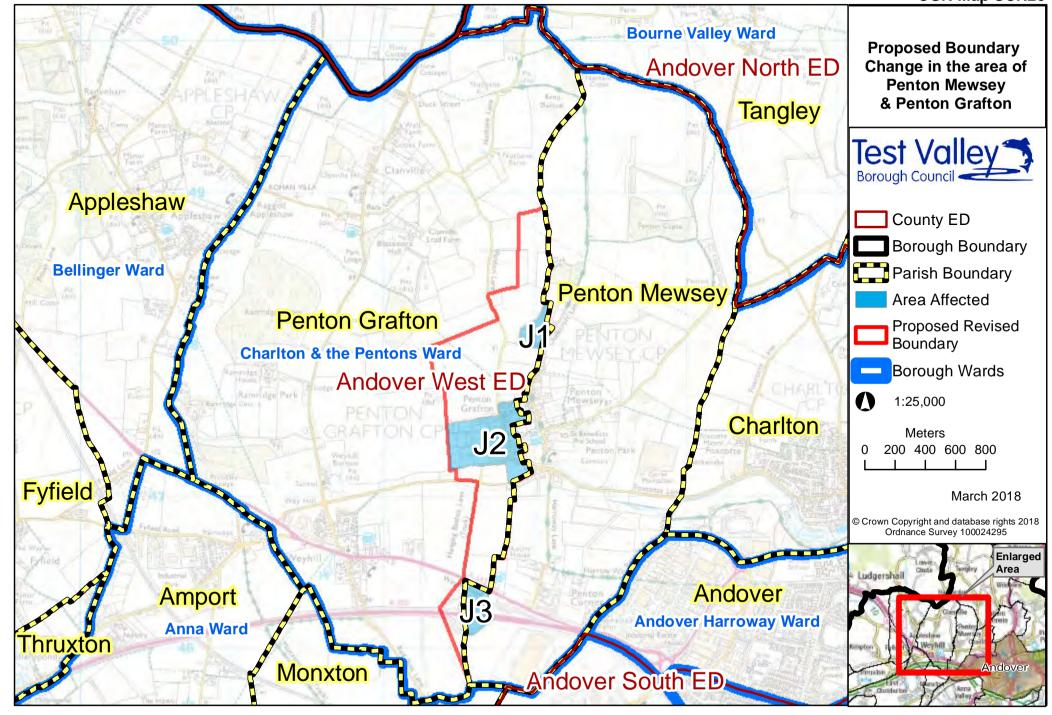


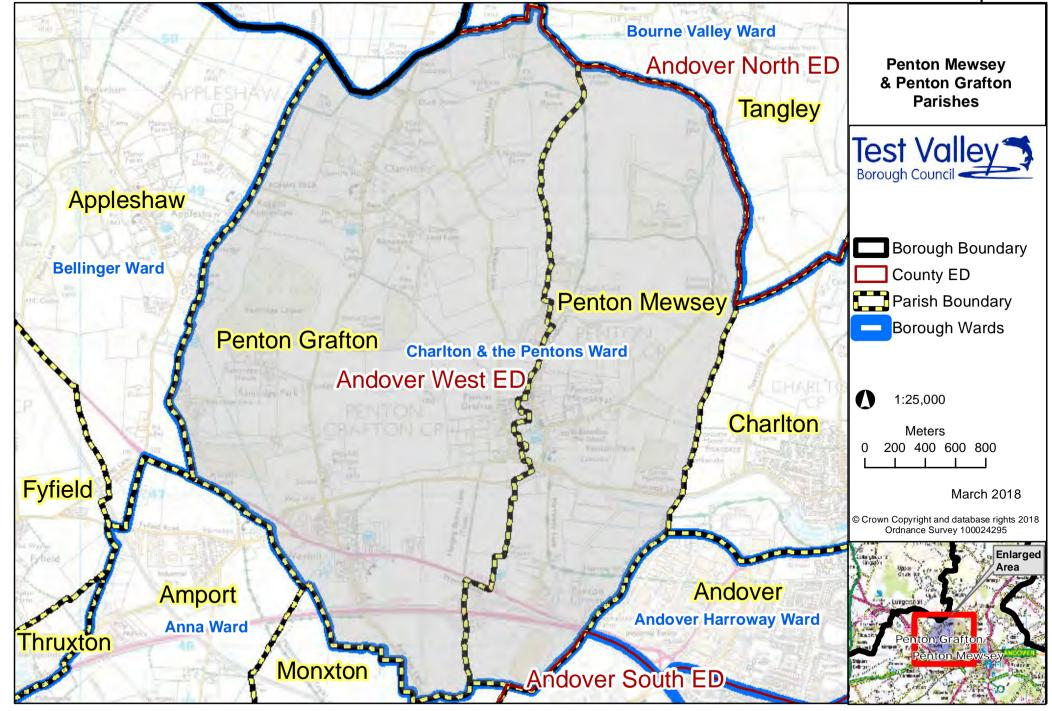




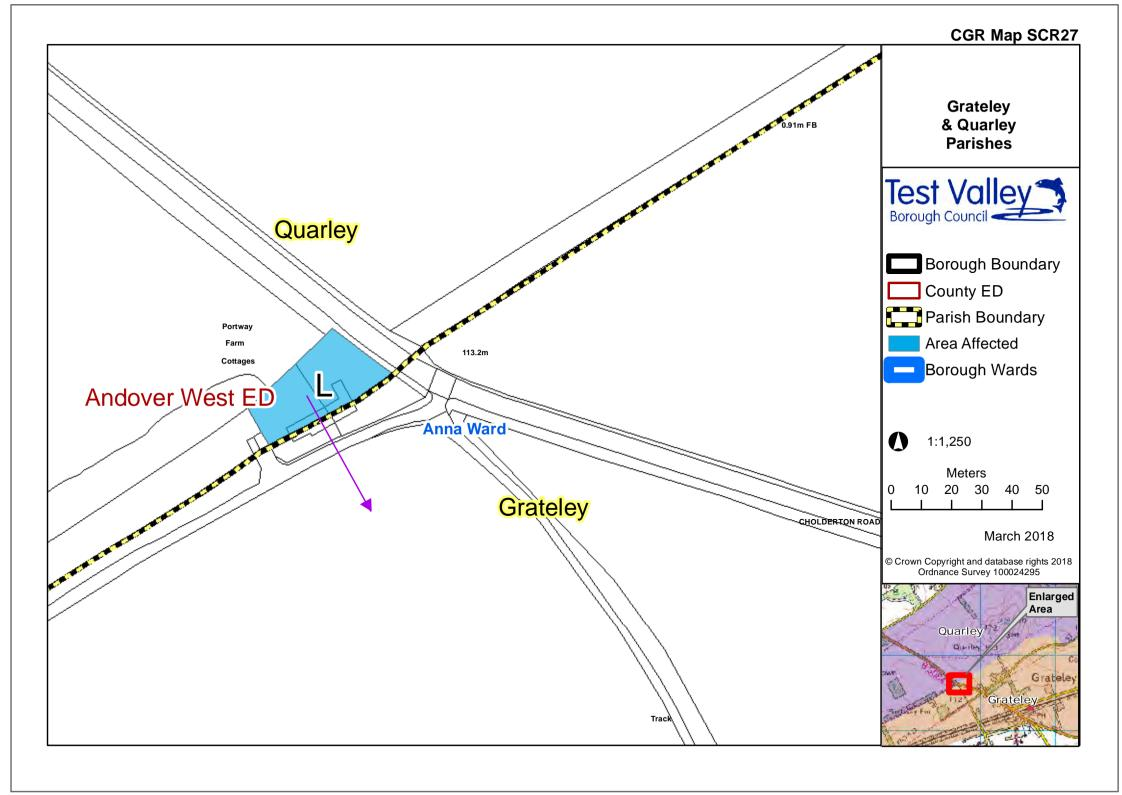
**CGR Map SCR19A Bourne Valley Ward Proposed Boundary** Andover North ED Change in the area of Charlton Enham Alamein Playing Field Path Test Valley
Borough Council Springfield County ED Borough Boundary Existing Parish Boundary Home -- Proposed Boundary Farm -- Change Area Affected Charlton Borough Wards Charlton & the Pentons Ward Andover West ED **Andover Harroway Ward** 1:5,000 Andover Charlton Meters 100 150 200 50 Bore Hole March 2018 © Crown Copyright and database rights 2018 Ordnance Survey 100024295 GOCH WAY Collects Enlarged Collects Peril Lake - Weir Watercress Overflow

**CGR Map SCR19B Proposed Boundary** Change in the area of Charlton Test Valley
Borough Council Tangley County ED Borough Boundary Existing Parish Boundary Andover North ED **Bourne Valley Ward** -- Proposed Boundary -- Change Area Affected Penton Mewsey Borough Wards Enham Alamein 1:10,000 Meters 100 200 300 March 2018 © Crown Copyright and database rights 2018 Ordnance Survey 100024295 Charlton Charlton & the Pentons Ward Enlarged Andover West ED Andover Harroway And

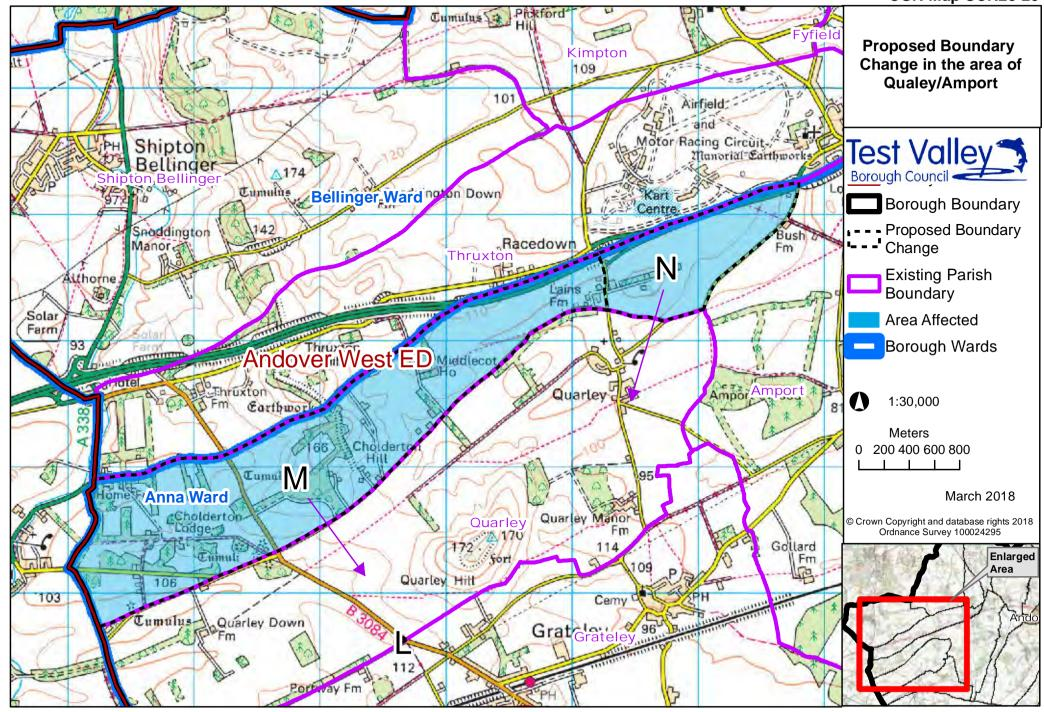


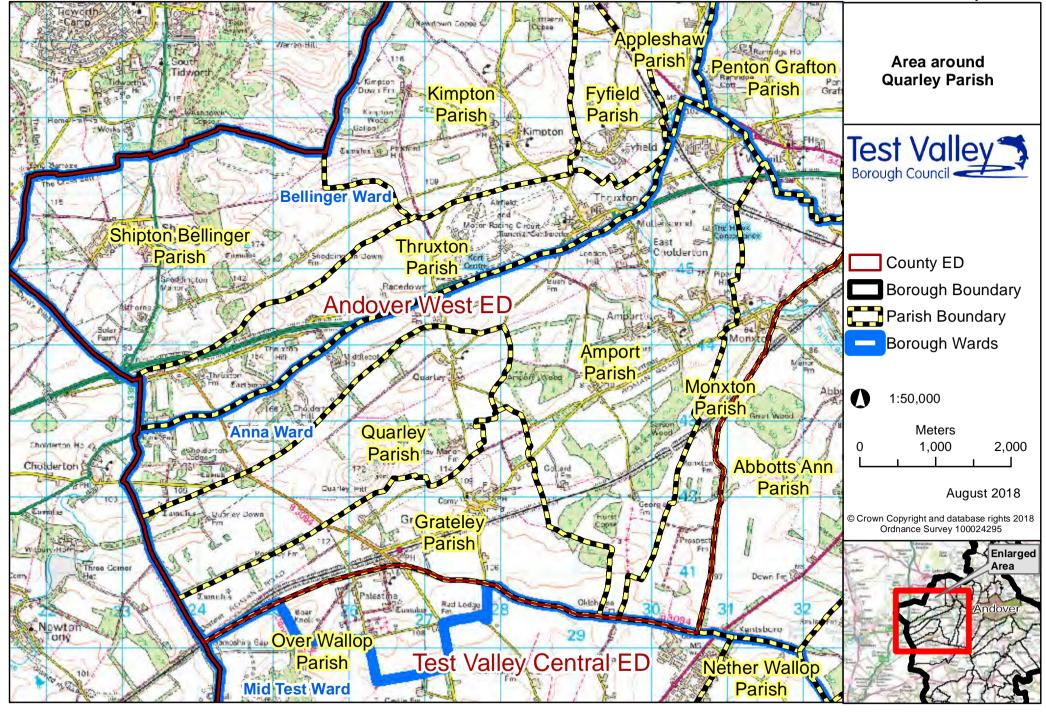


89m



CGR Map SCR28-29

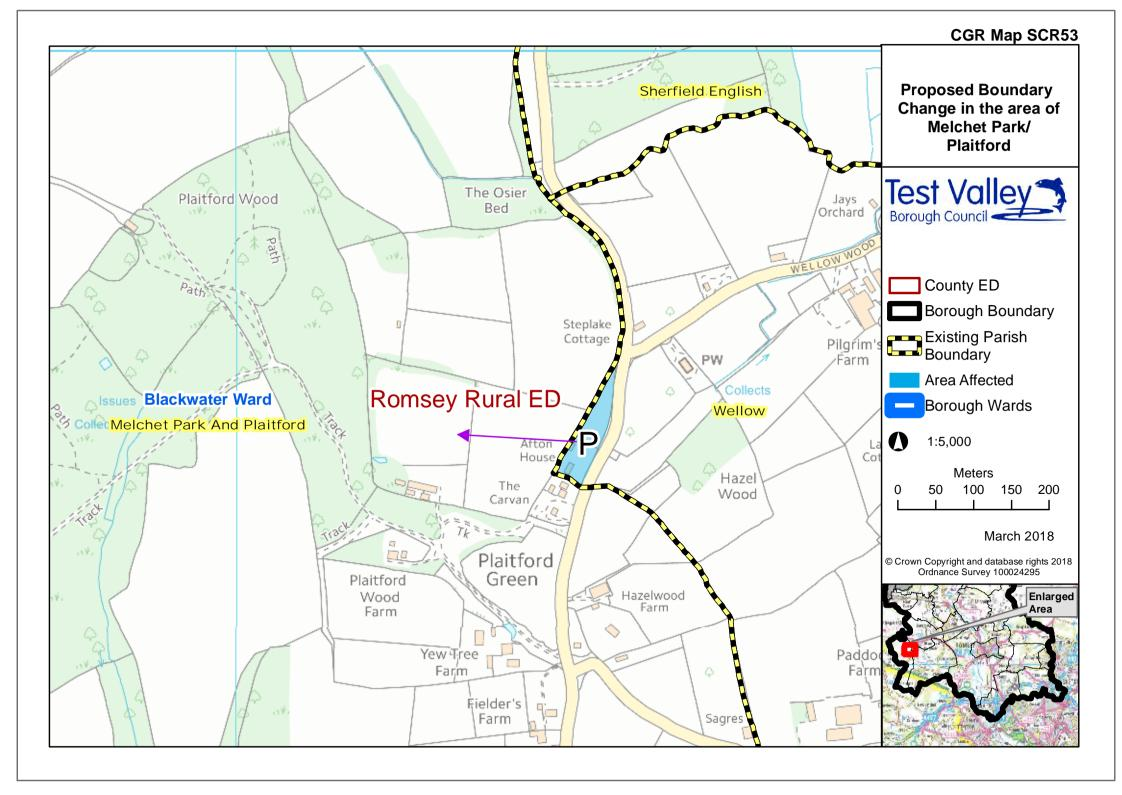


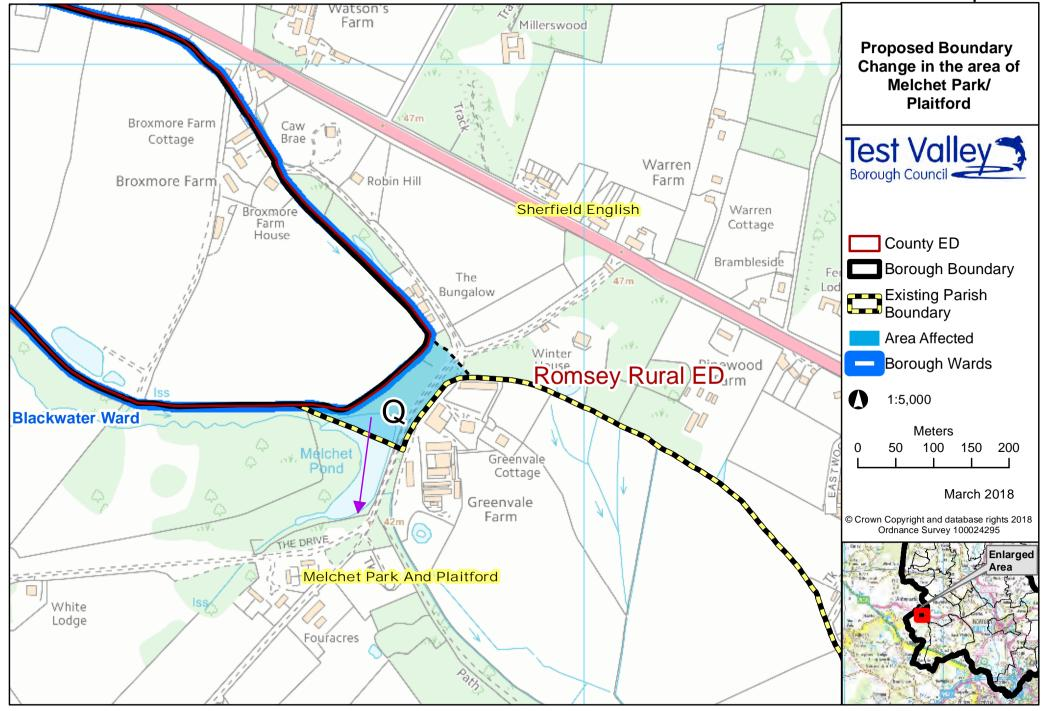


**CGR Map SCR32 Proposed Boundary** Gavelacre Change in the area of Long Parish/ **Barton Stacey** Test Valley
Borough Council County ED Longparish Borough Boundary -- Proposed Boundary -- Change Existing Parish Boundary Area Affected Test Valley Central ED **Harewood Ward** Borough Wards 1:1,250 Meters 10 20 30 40 Barton Stacey March 2018 © Crown Copyright and database rights 2018 Ordnance Survey 100024295 Enlarged Area Longparis Wherwell Barton Stacey Wherwell

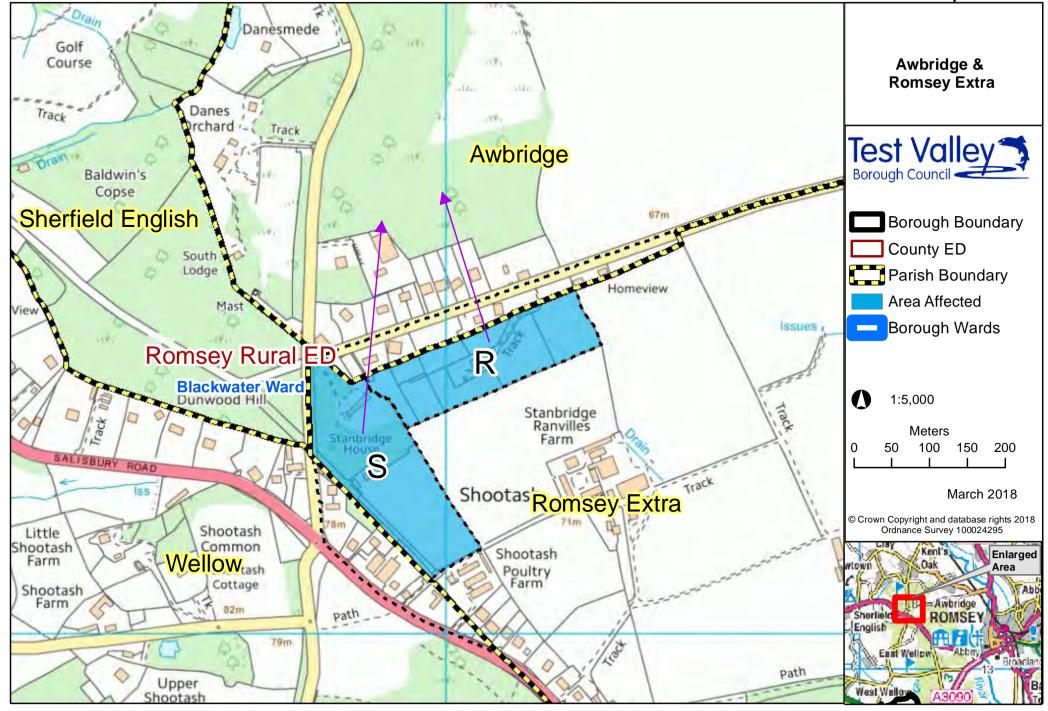
CGR Map SCR36-37 **Proposed Boundary** Change in the area of Longstock/ Stockbridge Lower Manor Test Valley
Borough Council County ED Cottages Longstock Borough Boundary **Existing Parish** Blue Ridge Boundary Test Valley Central ED **Mid Test Ward** Borough Wards 1:8,000 Longstock Stockbridge Meters 0 50 100 150 200 Stockbridge Windover March 2018 © Crown Copyright and database rights 2018 Ordnance Survey 100024295 Salisbury Hill Enlarged Houghton Road Houghton Hatcher

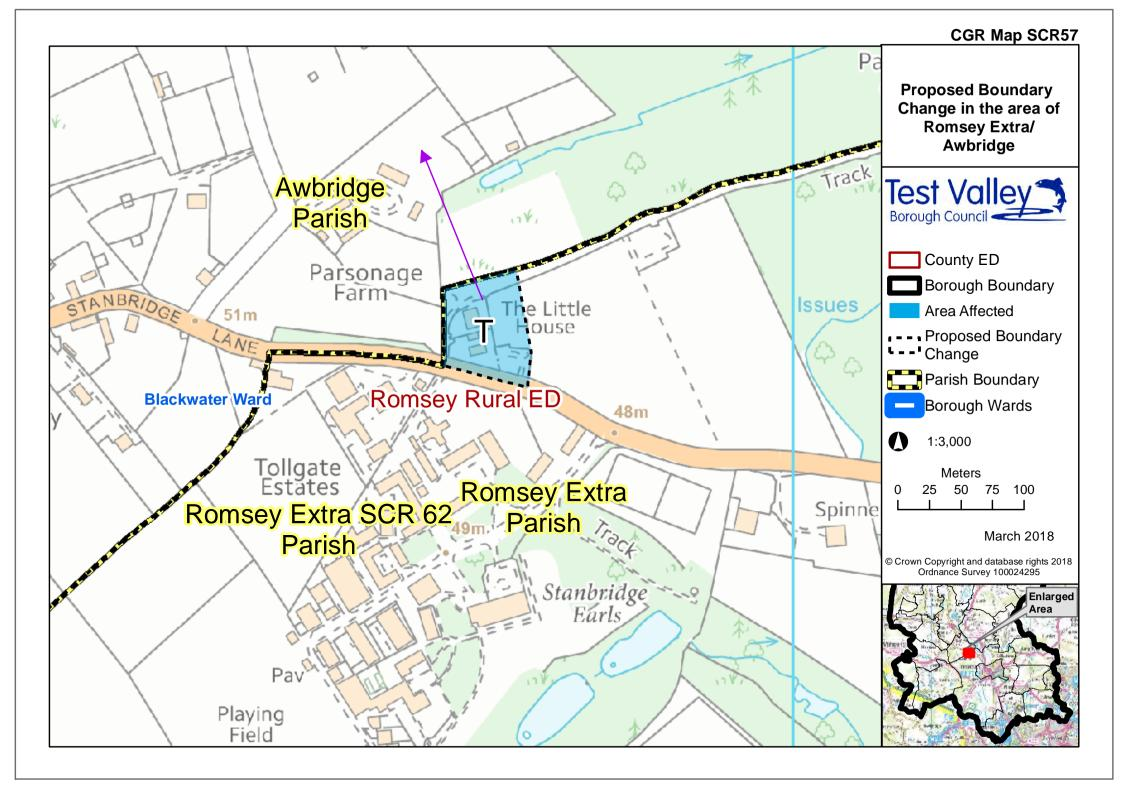
**CGR Map SCR46 Proposed Boundary** Nether Wallop Change in the area of **West Tytherley** Frenchmoor **Buckholt** Broughton Houghton Westerstray Broughton Test Valley
Borough Council Buckholt Houghton Dray Test Valley Central ED County ED Borough Boundary Existing Parish Boundary Mid Test Ward West Tytherley Bossington Borough Wards 1:50,000 Romsey Rural Meters 500 1,000 1,500 2,000 East Tytherley March 2018 Frenchmoor © Crown Copyright and database rights 2018 Ordnance Survey 100024295 Grimstead Mottisfont **Enlarged** East Dean Blackw Michelme Croer Lockerley Critehall

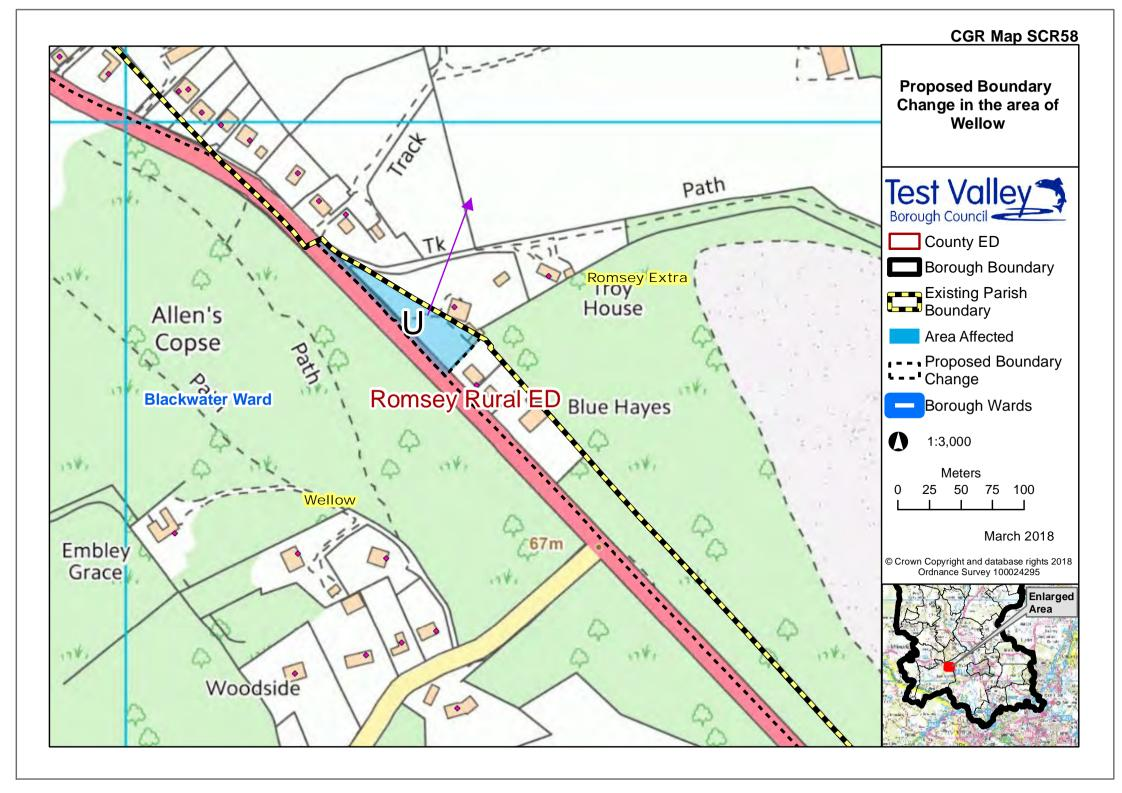




CGR Map SCR55-56

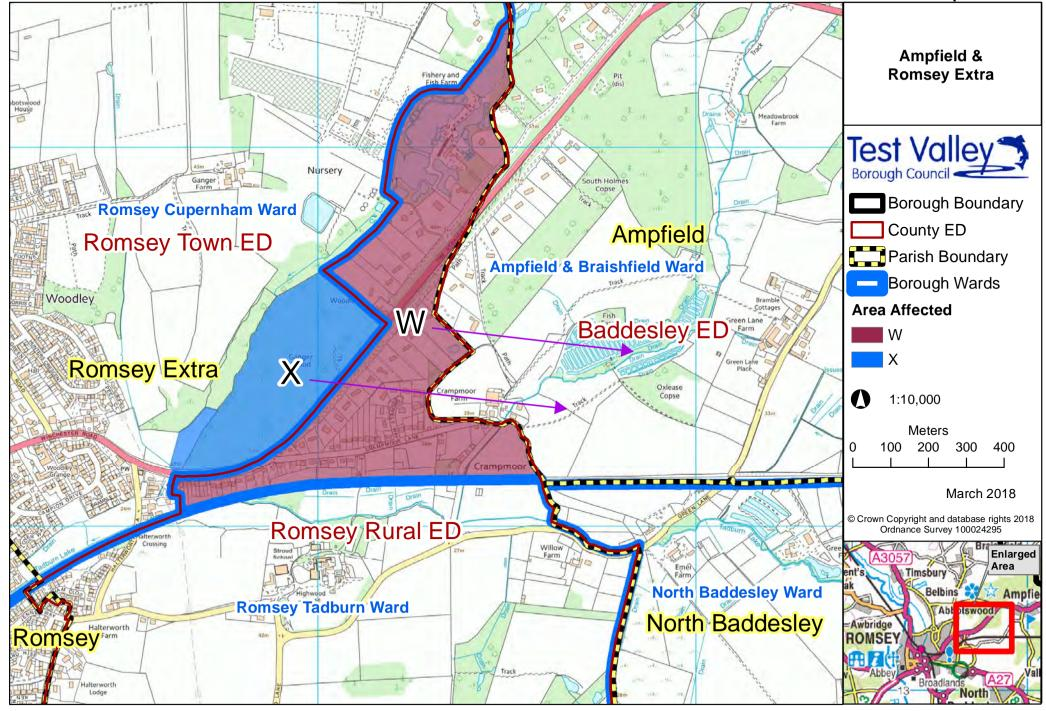




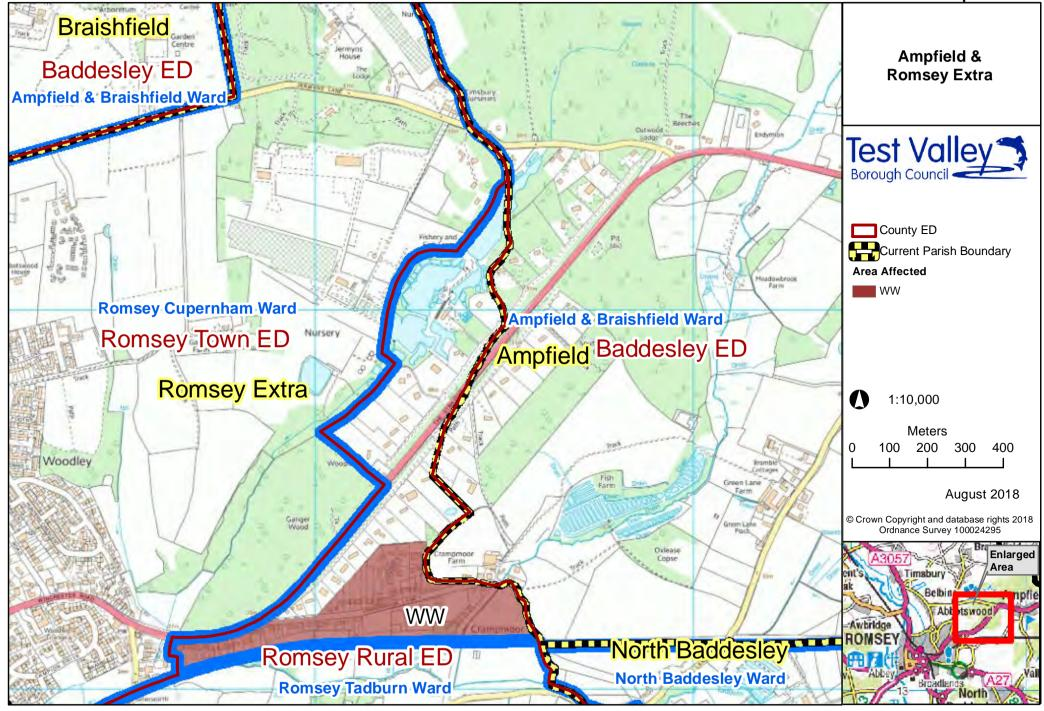


**CGR Map SCR60 Proposed Boundary** Change in the area of Braishfield/ Braishfield Lower Slackstead **Ampfield** Test Valley
Borough Council Pucknall County ED Borough Boundary Braishfield Existing Parish Boundary Area Affected ■ ■ ■ Proposed Boundary -- Change Baddesley ED Ampfield & Braishfield Ward Borough Wards 1:10,000 Meters 100 200 300 **Ampfield** March 2018 © Crown Copyright and database rights 2018 Ordnance Survey 100024295 Enlarged Romsey Cupernham Ward Romsey Town ED Romsey Extra

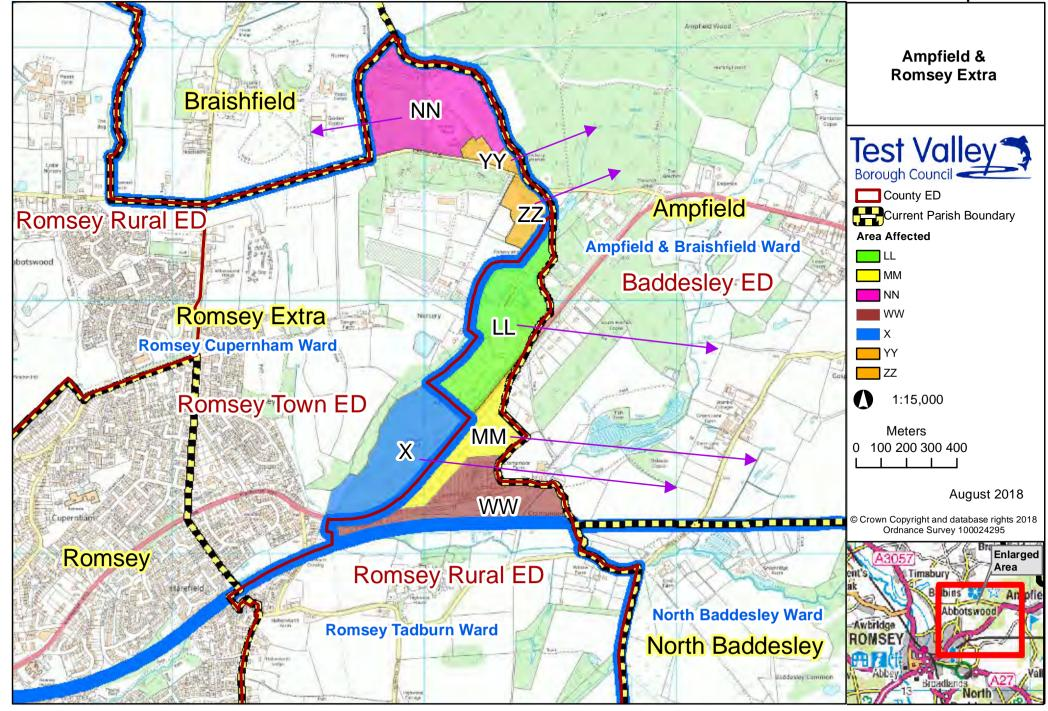
CGR Map FCR62-63



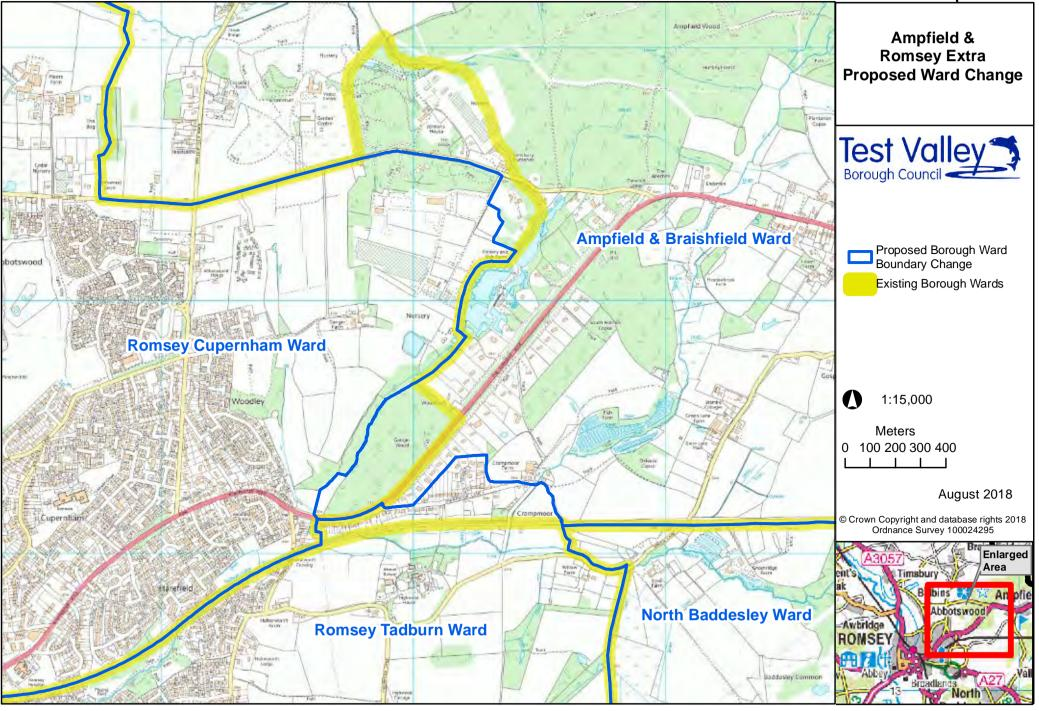
**CGR Map SCR62A** 



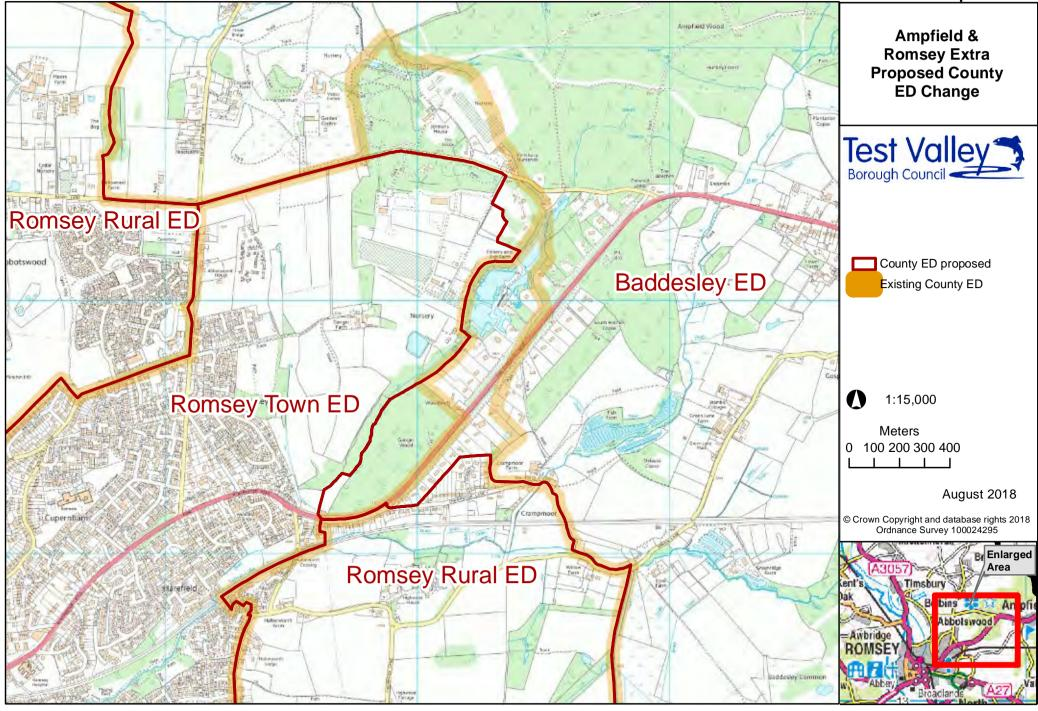
**CGR Map SCR62B** 



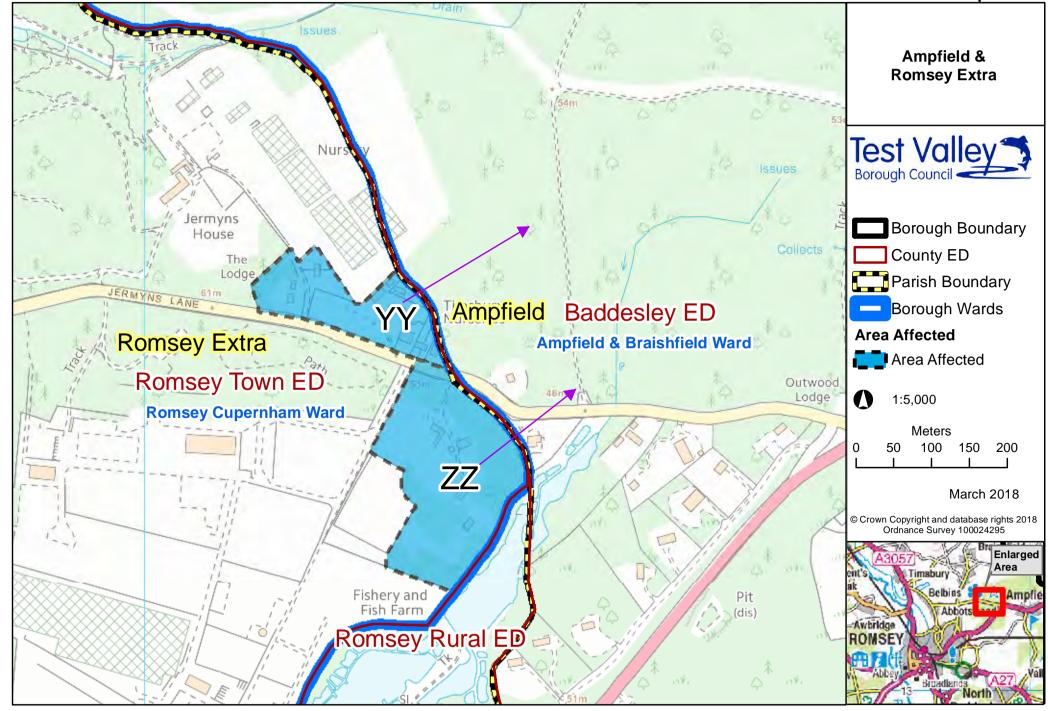
**CGR Map SCR62C** 



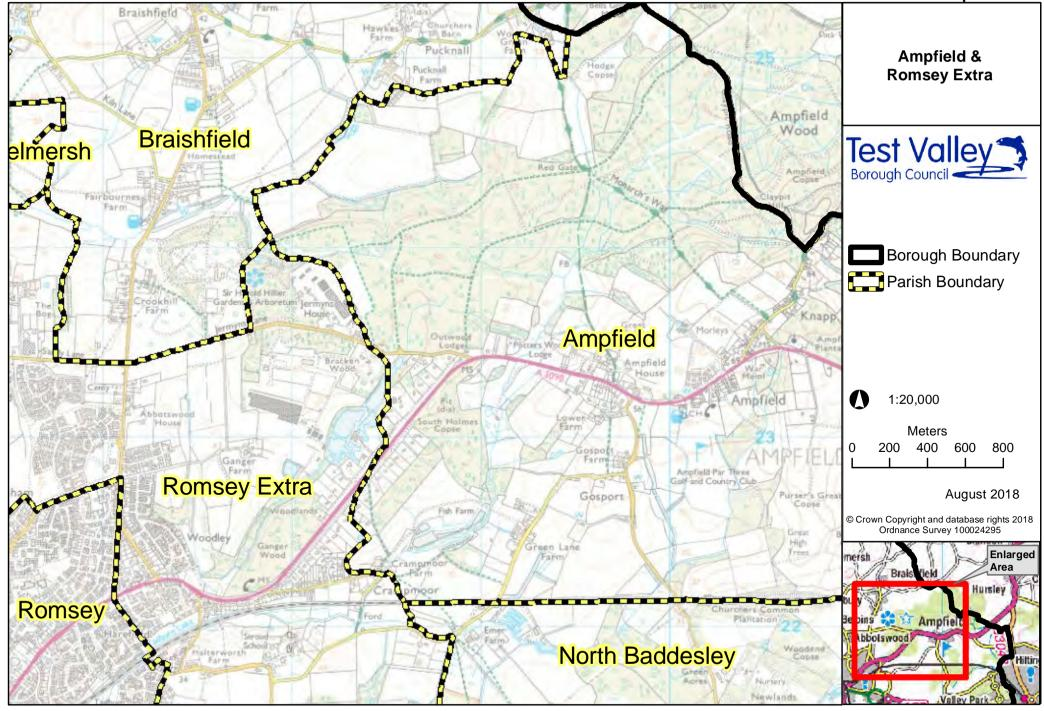
**CGR Map SCR62D** 



**CGR Map SCR64** 



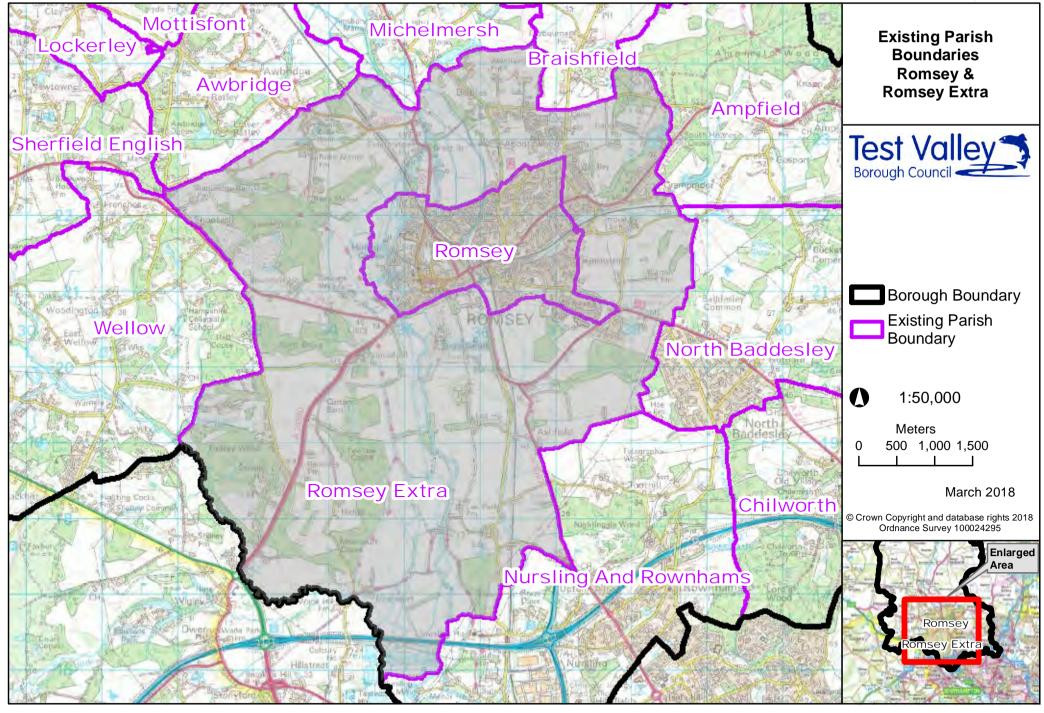
**CGR Map SCR64A** 



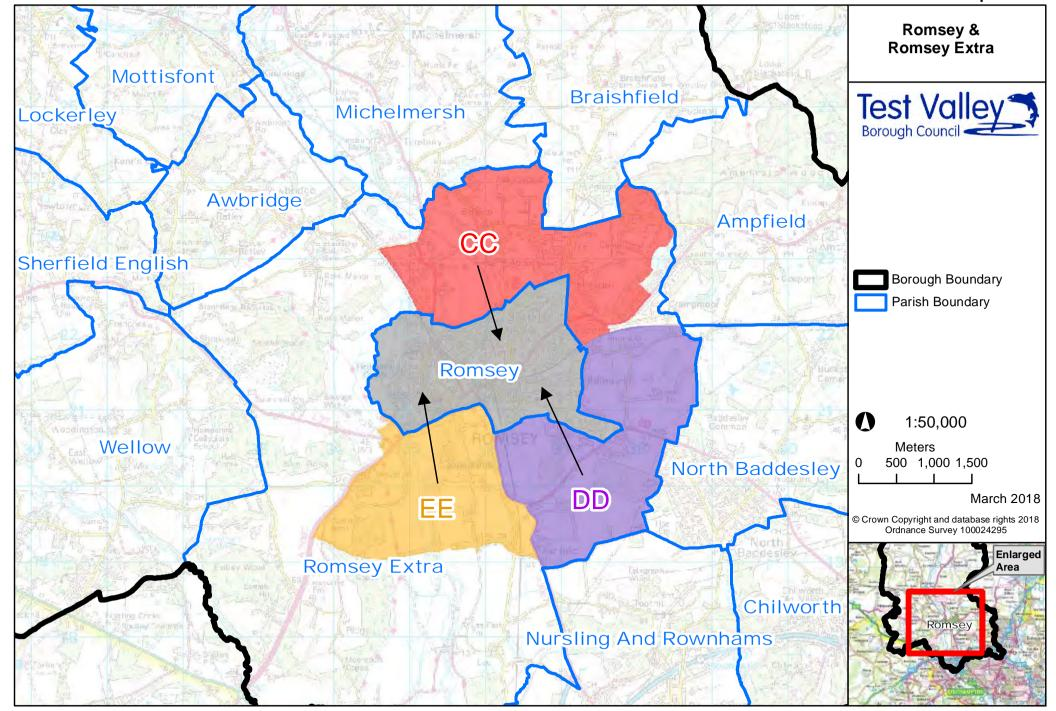
**CGR Map SCR65 Proposed Boundary** Change in the area of North Baddesley/ Gosport **Ampfield** Romsey Town ED Test Valley
Borough Council **Ampfield Ampfield & Braishfield Ward** County ED Borough Boundary Existing Parish Boundary Area Affected ■ ■ ■ Proposed Boundary AA -- Change Borough Wards Baddesley ED Romsey Extra 1:10,000 Romsey Rural ED Meters Burthar Can Plantatio 100 200 300 400 North Baddesley **North Baddesley Ward** March 2018 **Romsey Tadburn Ward** Baddesley Common © Crown Copyright and database rights 2018 Ordnance Survey 100024295 Baddeslay Enlarged

**CGR Map SCR66 Proposed Boundary** Change in the area of Chilworth/ Valley Park Ward **North Baddesley** Valley Park Test Valley®
Borough Council addeslev County ED **North Baddesley Ward** Baddesley ED Borough Boundary North Baddesley Great Existing Parish Boundary Area Affected Great Cover. ■ ■ ■ Proposed Boundary -- Change Borough Wards legtrough your 1:10,000 BB Meters 100 200 300 400 March 2018 © Crown Copyright and database rights 2018 Ordnance Survey 100024295 Chilworth Enlarged Chilworth, Nursling & Rownhams Ward Romsey Rural ED Austins Galf Course Golf Course

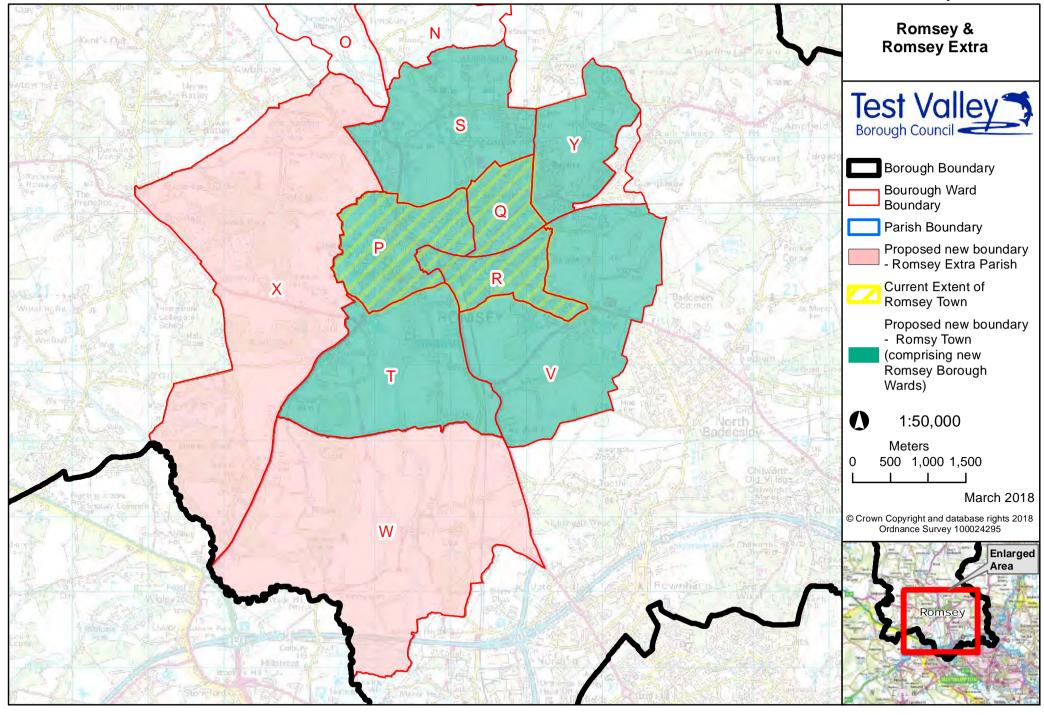
## **CGR Map SCR67**



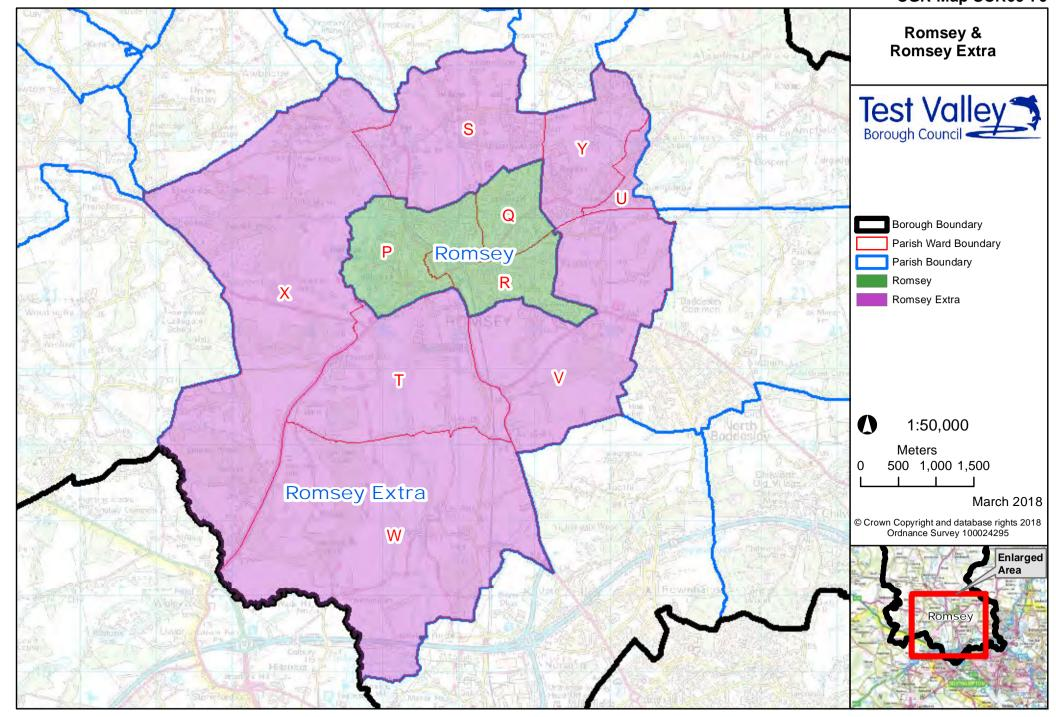
## **CGR Map SCR68**

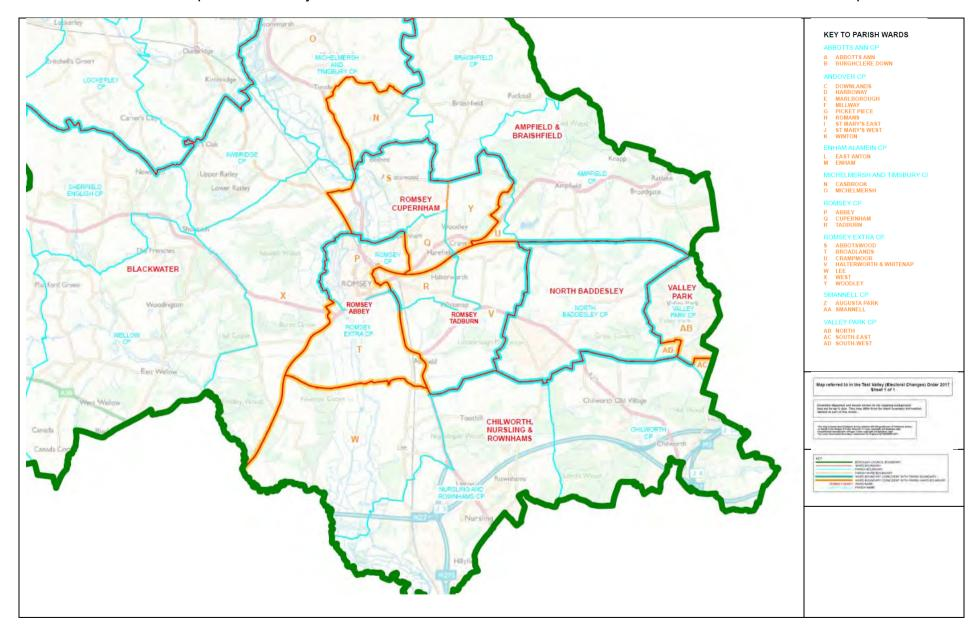


## CGR Map SCR68A/B



## CGR Map SCR69-70





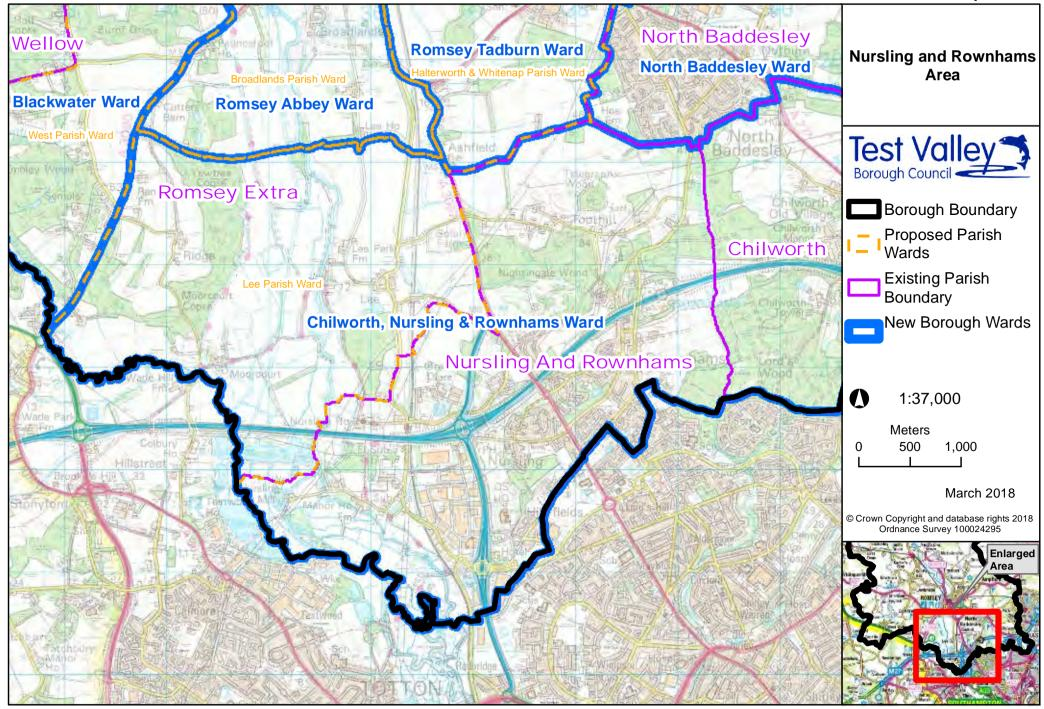
**CGR Map SCR71 Proposed Boundary** Change in the area of North Baddesley/ **Valley Park** Ampfield & Braishfield Ward Test Valley
Borough Council Caravan Flexford Nature County ED Reserve Borough Boundary Existing Parish Boundary Area Affected Thorn Hill ■ ■ ■ Proposed Boundary -- Change Bridge Baddesley ED DD Borough Wards **North Baddesley Ward** 1:5,000 North Baddesley Meters Flexford 100 150 50 House March 2018 © Crown Copyright and database rights 2018 Ordnance Survey 100024295 Enlarged Valley Park Ward Valley Park Clothiers Copse

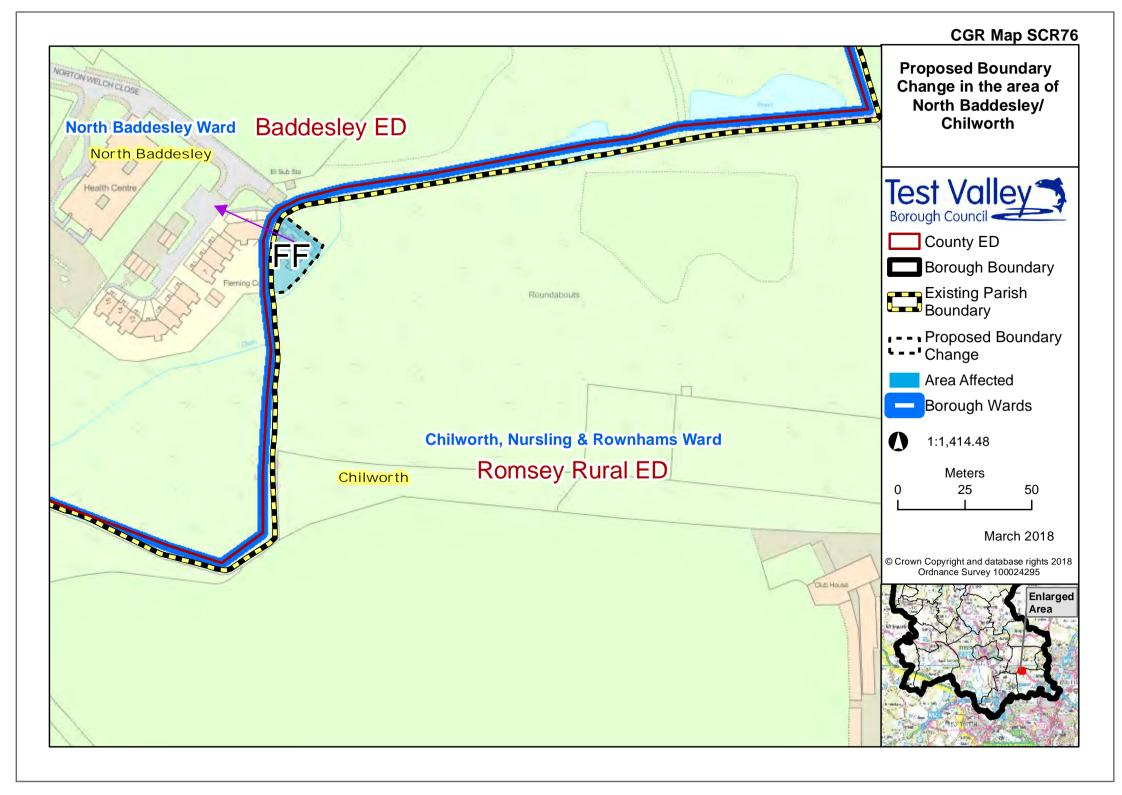
**CGR Map SCR72** Mid Test Ward Braishfield **Proposed Boundary** Ampfield & Braishfield Ward Test Valley Central ED Change in the area of Parish Michelmersh Romsev Hyde Fm Parish **Baddesley ED** Test Valley
Borough Council Awbridge County ED **A1** Parish Borough Boundary Area Affected Romsey Extra A4 Proposed Boundary Awbridge Lower. -- Change Parish Parish Boundary Romsey Cupernham Ward Romsey Rural ED Blackwater Ward Borough Wards 1:30,198.19 nbridge Ranvilles Roke Manor Meters Romsey Town ED 500 1.000 Squabb Wood Romsey March 2018 **Parish** © Crown Copyright and database rights 2018 Ordnance Survey 100024295 alterworth Enlarged Wellow Romsey Tadburn Ward Romsey Abbey Ward Parish Romsey Extra SCR 62 ParishBroadlands Burnt Grove

**CGR Map SRC72 A Awbridge** Awbridge & Sherfield English Romsey Extra Test Valley
Borough Council Stanbridge Ranvilles Shootash Borough Boundary Shootash Little Shootash County ED Shootash Parish Boundary Cottage Shootash Romsey Extra Area Affected Borough Wards Romsey Rural ED **Blackwater Ward** 1:7,500 Shootash Tanners Copse Court Meters 50 100 150 200 Wellow March 2018 © Crown Copyright and database rights 2018 Ordnance Survey 100024295 Woodside Merryhill Kings Enlarged Lake Emblewood Tanglewood Woodview Spouts Copse Jays West Wello

**CGR Map SCR73** Ampfield & Braishfield Ward Area of **Valley Park** Test Valley

Borough Council County ED North Baddesley Borough Boundary North Baddesley Ward Existing Parish Boundary Baddesley ED Valley Park Ward Borough Wards 1:15,000 Meters 0 100 200 300 March 2018 © Crown Copyright and database rights 2018 Ordnance Survey 100024295 Enlarged Chilworth, Nursling & Rownhams Ward Romsey Rural ED **Chilworth** 





**CGR Map SCR77** Waln Cot **Proposed Boundary** Laurel Change in the area of Cottage Michelmersh **Blackwater Ward** Test Valley
Borough Council County ED Borough Boundary Sharpes Lauriston Stragwyne Existing Parish Boundary -- Proposed Boundary Cranford -- Change Baddesley ED Braishfield Michelmersh uirrels Area Affected Romsey Rural ED Borough Wards GG 1:5,000 Casbrook Ampfield & Braishfield Ward Common Meters 100 150 200 50 Gas NEWPOR Little Casbrook Distribution Haven Station Common March 2018 © Crown Copyright and database rights 2018 Ordnance Survey 100024295 Ilignus Enlarged Refuse Tip (Public) Fairbourne

**CGR Map SCR79 Proposed Boundary** Change in the area of Romsey/Romsey Extra Feltham Close **Romsey Cupernham Ward** Test Valley®
Borough Council County ED Borough Boundary Existing Parish Boundary Romsey Extra Romsey Rural ED Area Affected Borough Wards Romsey Tadburn Ward 1:1,250 JENNER WAY Meters 20 30 40 50 10 Romsey Town ED Romsey March 2018 © Crown Copyright and database rights 2018 Ordnance Survey 100024295 Enlarged

**CGR Map SCR 80 Proposed Boundary** Change in the area of Over Wallop/ Nether Wallop Shelter Test Valley®
Borough Council County ED Playground Borough Boundary Existing Parish Boundary Over Wallop -- Proposed Boundary layground -- Change Area Affected **Mid Test Ward** Test Valley Central ED Borough Wards 1:1,500 Nether Wallop Meters 0 10 20 30 40 50 April 2018 © Crown Copyright and database rights 2018 Ordnance Survey 100024295 Mast Enlarged

**CGR Map SCR82** Request to move Brook House into Awbridge **Parish** trels **Brook House.** Newtown Road. Hazelwood A Sam Falmockerley Cala Awbridge, SO51 0GG Rona **Mid Test Ward** Little Test Valley
Borough Council **Parish** Orchard Daneswood Collects Butler's The Wood - Hollies Dunwood County ED Hilltop Farm **Borough Boundary** Area Affected Drovers Way Parish Boundary **Awbridge** Borough Wards Romsey Rural ED Parish 1:5,000 D Golf Course Meters 100 200 **Blackwater Ward** Sherfield English Highfield March 2018 Parish © Crown Copyright and database rights 2018 Ordnance Survey 100024295 Enlarged Danes Garden House Path Danes